# Climate Change Adaptation & Conservation -A New Paradigm Greg Czarnecki

Office of Conservation Science PA Dept. of Conservation and Natural Resources

#### **<u>Climate Change Adaptation</u>**

Helping human and natural systems cope with:

• the direct effects of climate change

 human responses to climate change



#### Mendenhall Glacier, Alaska



# Has Climate Change Begun?

- The first 8 years of this century are among the top 10 warmest on record.
- Sea surface temperatures this year are the highest ever recorded.
- The past three years have had the smallest amount of arctic sea ice ever recorded.
- Sea level is rising 80% faster than predicted due to climate change.



# Maybe It's Natural?

- We're in a period of decreased solar output
- CO<sub>2</sub> hasn't been this high in 800,000 years
- CO<sub>2</sub> is rising 10x faster than it has in at least 22,000 years
- CO<sub>2</sub> fingerprints show the CO<sub>2</sub> is from us



Hubbard Glacier, Alaska

# How Will Species Respond?

#### <u>"I don't mind"</u>




#### Extinction



#### **Climigration**

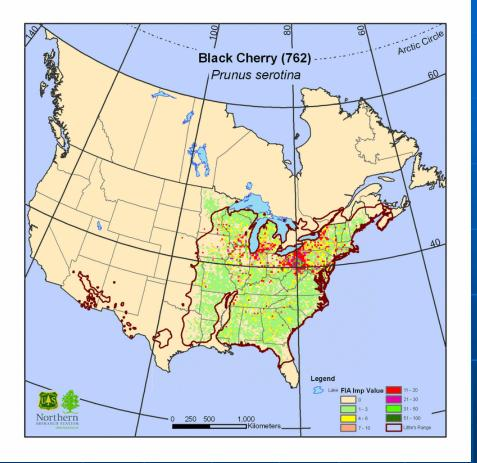


## Are Species Being Affected Yet?

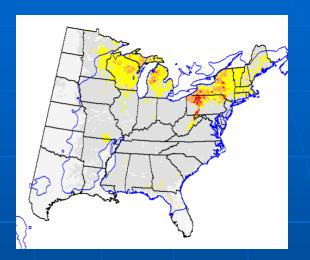




#### Doubling of CO<sub>2</sub>



Current distribution (Source: USFS)



Tripling of CO<sub>2</sub>



# Invasive Species



Kudzu


Woolly Adelgid



## Conservation . . .

. . . used to be focused on preservation and restoration

. . . must now be based on future conditions



# Determine which species will be most affected

#### Climate Change Vulnerability Index

- Factors considered:
  - Dispersal ability
  - Genetic variation
  - Documented response to climate change
  - Habitat vulnerability & specificity
    - Others



#### Pennsylvania Natural Heritage Program



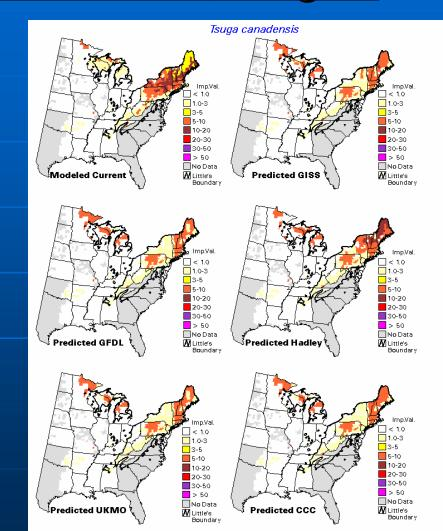
### Shift Emphasis to Monitoring

- Knowing where things are now or where they once were is no longer as important as evaluating how they're responding to climate change
- Major federal focus and likely to be well funded in the future



## **Predict Distribution Changes**

- Maps predict where favorable conditions will exist for a species
- •Species move habitats & communities don't
- •No guarantee that a species will move



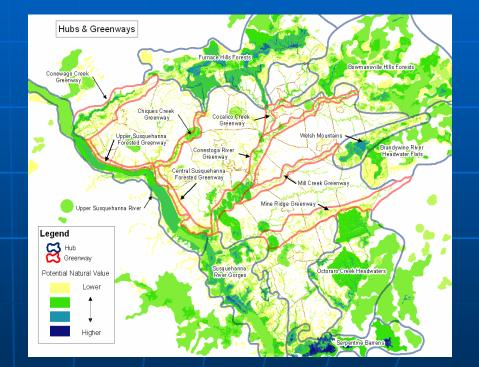
Prasad, A. M. and L. R. Iverson. 1999-ongoing. A Climate Change Atlas for 80 Forest Tree Species of the Eastern United States [database]. http://www.fs.fed.us/ne/delaware/atlas/index.html, Northeastern Research Station, USDA Forest Service, Delaware, Ohio.

## Identify Priority Conservation Areas


Refuges & corridors

 Public lands will be a critical component


• Can help to prioritize grants for acquisition, easements, etc.



# **Preserve Ecosystem Function**



## Maintain Ecosystem Resilience



## Work Across Borders

# Geographic Organizational Internal



# <u>The New Approach to Conserving</u> <u>PA's Biodiversity</u>

- Identify those species most at risk
- Shift emphasis from inventory to monitoring
- Model distribution changes
- Identify priority conservation area
- Manage for ecosystem function & resilience
- Work across borders

