2009 ANTHRACITE UNDERGROUND MINES REPORTING PRODUCTION LISTED BY COUNTY

Columbia County										
Company	Permit	Site Name	Surface Permit Acres	Total Tons Production	Mineral	Number of Employees	Hours Worked	Accidents		
								Fatal	Non- Fatal	
UAE Coalcorp Assoc	19881301	UAE Coalcorp Harmony Mine	34.1	113,031	Lykens Valley #2	41	82,296	0	7	
Columbia County Total	1		34.1	113,031		41	82,296	0	7	

Dauphin County

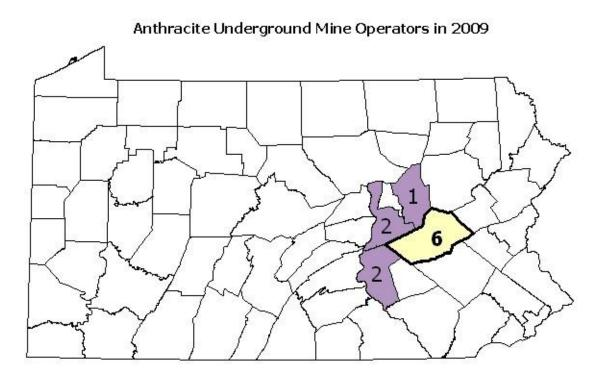
Company	Permit	Site Name	Surface Permit Acres	Total Tons Production	Mineral	Number of Employees	Hours Worked	Accidents	
								Fatal	Non- Fatal
Ladnar Inc	22041301	Ladnar Mine	3.0	0	Lykens Valley #7	2	120	0	0
S & M Coal Company	22851304	Buck Mountain Mine	4.2	3,526	Buck Mountain	4	8,640	0	0
Dauphin County Total	2		7.2	3,526		6	8,760	o	0

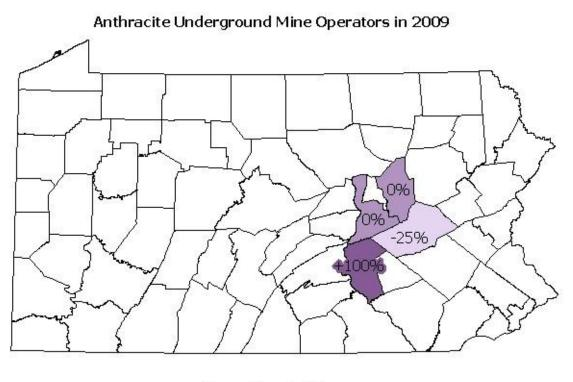
Northumberland County										
Commonw	Permit	Site Name	Surface Permit Acres	Total Tons Production	Mineral	Number of Employees	Hours Worked	Accidents		
Company								Fatal	Non- Fatal	
Bear Gap Coal Co	49861303	N & L Slope Mine	2.8	4,930	Lykens Valley #4	4	7,140	0	0	

FKZ Coal Inc	49971301	No 1 Mine	3.5	2,878	Mammoth Middle Split	7	9,851	0	0
Northumberland County Total	2		6.3	7,808		11	16,991	0	0

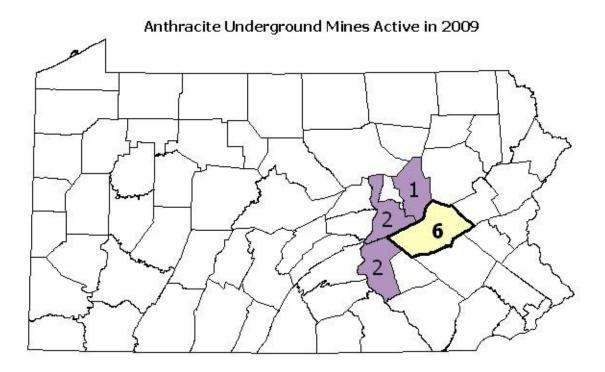
Schuylkill County

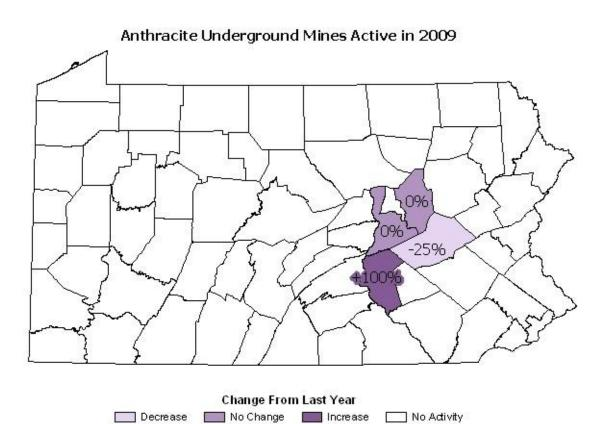
Company	Permit	Site Name	Surface Permit Acres	Total Tons Production	Mineral	Number of Employees	Hours Worked	Accidents	
	Permit							Fatal	Non- Fatal
Alfred Brown Coal	54011301	Brown 7 Ft Mine	3.0	3,567	Seven Foot	4	5,410	0	0
B & B Anthracite Coal Co	54851325	Rock Ridge Mine	8.0	12,706	Buck Mountain	9	15,925	0	0
Joliett Coal Co	54991301	Joliett Coal 3 Mine	3.0	0	Lykens Valley #3	2	70	0	0
Little Buck Coal Co	54851342	Little Buck Mine	5.0	0	Seven Foot	1	80	0	0
Orchard Coal Co Inc	54901302	Orchard Coal Mine	5.0	15,259	Orchard	10	18,056	0	0
RS & W Coal Co	54851332	Woods Drift Mine	2.1	15,823	Rough	7	10,647	0	0
Schuylkill County Total	6		26.1	47,355		33	50,188	0	0

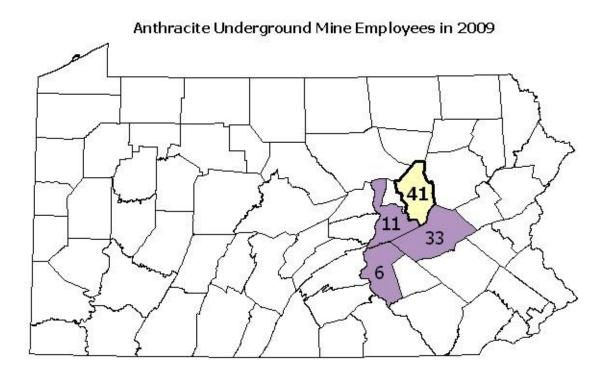


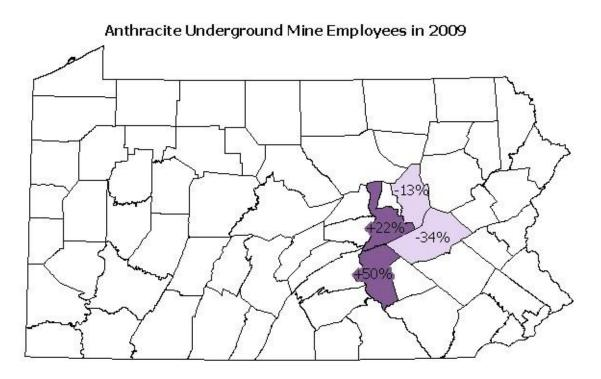












Change From Last Year
Decrease ____ No Activity

