ROAD NAME & TYPE

GENERAL

OVERALL

AR-CO-005

DRAWING NO

24-1600-70-28-A/LL113 9-AR-CO

2 of 4 LOCATION MAP AND ACCESS ROAD INDEX

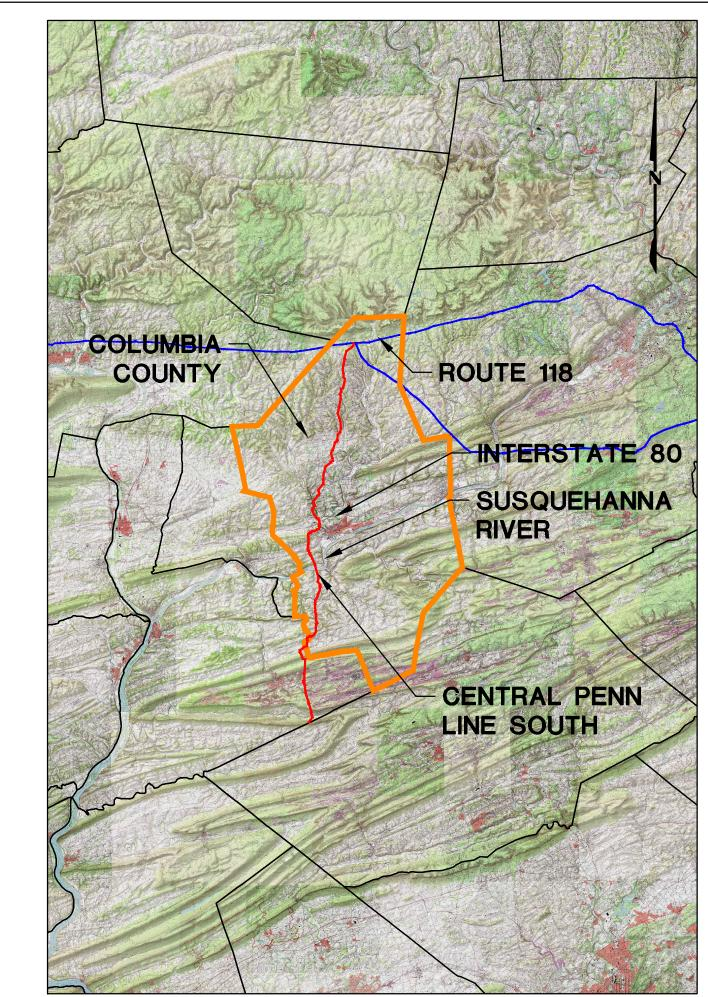
TYPICAL SECTIONS AND NOTES

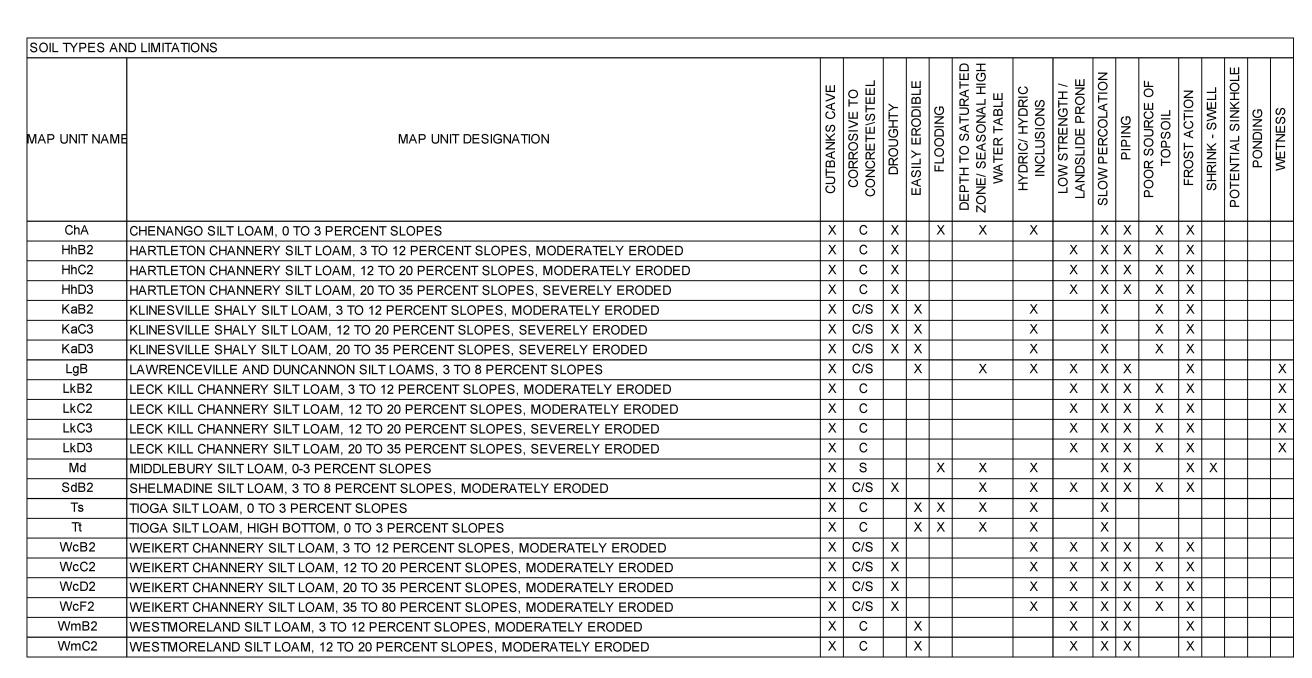
ACCESS ROADS - ROADWAY LAYOUT AND PROFILE

TYPICAL SECTIONS

TRANSCONTINENTAL GAS PIPE LINE COMPANY, LLC EROSION & SEDIMENT CONTROL AND LAYOUT PLANS FOR ACCESS ROADS ATLANTIC SUNRISE PROJECT PROPOSED 42" CENTRAL PENN LINE SOUTH

EAST CAMERON, COAL, RALPHO, CLEVELAND, FRANKLIN, MONTOUR, HEMLOCK, MT PLEASANT, GREENWOOD, AND JACKSON TOWNSHIPS COLUMBIA COUNTY, PENNSYLVANIA





CORROSIVE TO STEEL CORROSIVE TO CONCRETE C/S CORROSIVE TO STEEL AND CONCRETE

ENGINEER OF RECORD BL COMPANIES

4242 CARLISLE PIKE, SUITE 260 CAMP HILL, PA 17011 P:717-651-9850 F:717-651-9858



PENNSYLVANIA ACT 287 (1974) AS AMENDED BY PENNSYLVANIA ACT 199 (2004) REQUIRES NO LESS THAN THREE (3) WORKING DAYS AND NO MORE THAN (10) WORKING DAYS NOTICE TO UTILITIES BEFORE YOU EXCAVATE, DRILL, BLAST OR DEMOLISH.



	REVISIONS							
	NO.	DATE	BY	DESCRIPTION	W.O. NO.	снк.	APP.	ATLAN
	0	07/17/2015	BL	ISSUED FOR PADEP SUBMITTAL	1161503	DAK	SMK	1
	1	12/02/2015	BL	ISSUED FOR PADEP RESUBMITTAL	1161503	DAK	SMK]
7	2	OCT. 2016	BL	PADEP TECHNICAL DEFICIENCY RESPONSE #1	1161503	DAK	SMK	1
	3	APRIL 2017	BL	PADEP TECHNICAL DEFICIENCY RESPONSE #2	1161503	DAK	SMK	
	4	AUG. 2017	BL	PADEP TECHNICAL DEFICIENCY RESPONSE #3	1161503	DAK	SMK	
								DRAWN BY
								DIVWINDI
7								CHECKED
							l	

AASHTO AMERICAN ASSOCIATION OF STATE INV

OFFICIALS

ACCESS ROAD

ACRE/ACRES


DUCTILE IRON PIPE

GRADE TO DRAIN

HIGHWAY AND TRANSPORTATION LENGTH, LEFT LIMIT OF DISTURBANCE **MIGRATORY FISHES** ANTIDEGRADATION BEST AVAILABLE MF COMBINATION OF TECHNOLOGIES MAIN LINE VALVE NOT APPLICABLE PENNSYLVANIA DEPARTMENT OF **ENVIRONMENTAL PROTECTION** BEST MANAGEMENT PRACTICES **COLDWATER FISHES** REINFORCED CONCRETE PIPE STA STATION EROSION AND SEDIMENT CONTROL TGPL TRANSCONTINENTAL GAS PIPE LINE EROSION AND SEDIMENT CONTROL TROUT STOCKED FISHERY **GENERAL PERMIT - 2 EXCEPTIONAL VALUE** UNK UNKNOWN UNNAMED TRIBUTARY VERTICAL WARMWATER FISHES

> TRANSCONTINENTAL GAS PIPE LINE COMPANY, LLC NTIC SUNRISE PROJECT- PROPOSED 42" CENTRAL PENN LINE SOUTH

> > COLUMBIA COUNTY, PENNSYLVANIA



NOTE: FULL ROADS THAT ARE CROSSED OUT IN THE ABOVE TABLE HAVE BEEN REMOVED FROM THE PROJECT. PCSM PLANS THAT ARE CROSSED OUT IN THE ABOVE TABLE HAVE BEEN MOVED TO THE SEPARATE PCSM PLAN SET.

ACCESS ROADS COVER SHEET

OLC/JMS DATE: 4/2015 ISSUED FOR BID: 06/12/15 ISSUED FOR CONSTRUCTION REVISION: APPROVED BY: SMK DATE:

24-1600-70-28-A/LL113_9-AR-CO OF 4