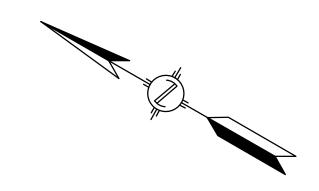
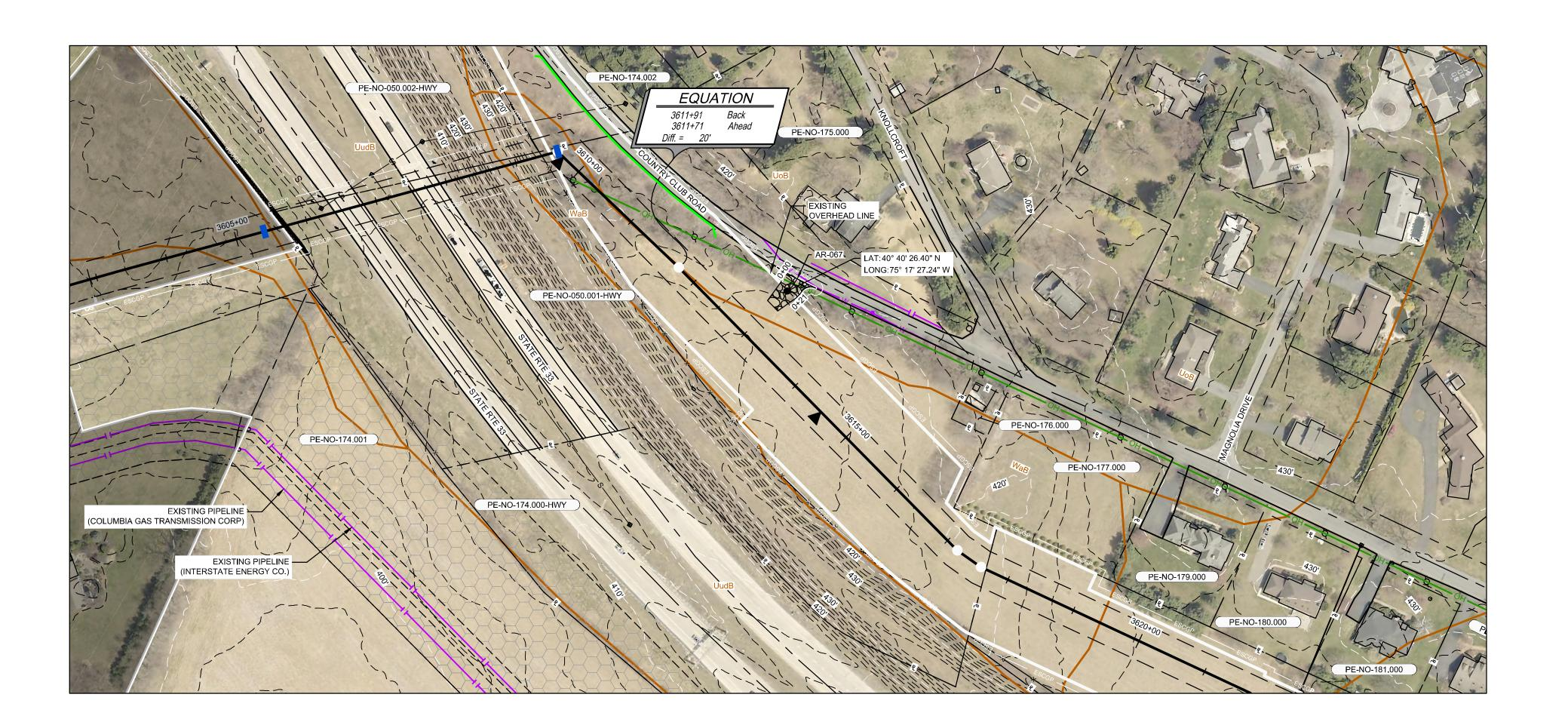
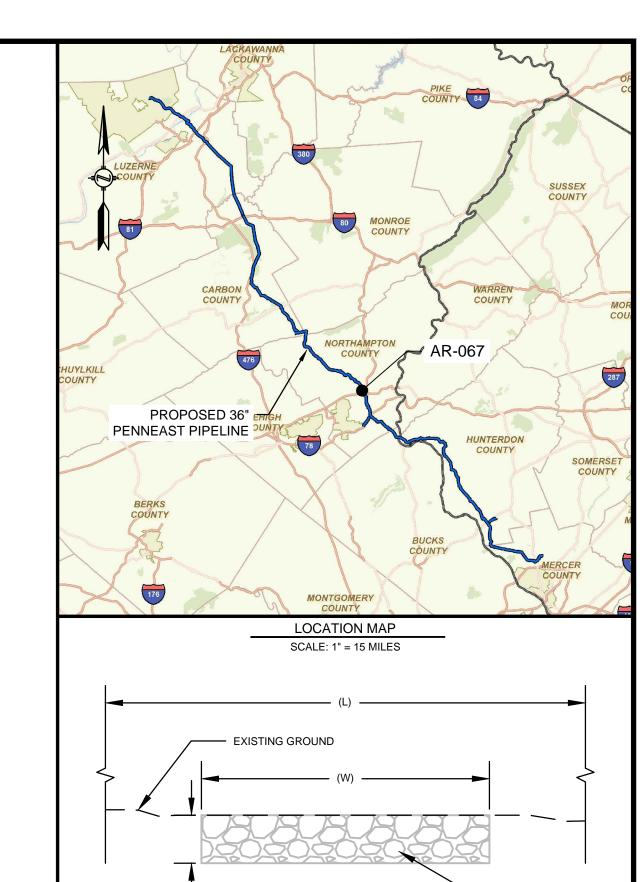
NORTHAMPTON COUNTY, PENNSYLVANIA







SEE NOTE 2

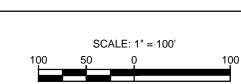
NOTES:
1. A TYPICAL LOD WIDTH OF 30' WAS UTILIZED FOR ACCESS ROADS WHERE

TYPICAL TEMPORARY ACCESS ROAD CROSS-SECTION DETAIL N.T.S.

POSSIBLE. LOD WIDTHS SHOWN DO NOT INCLUDE NECK DOWNS FOR CULVERTS.

2. DEPTH OF ROAD UNKNOWN. PURPOSE OF THIS SKETCH IS TO SHOW THE WIDTH AND TYPE OF THE EXISTING SURFACE.

ACCESS ROAD#	STATION RANGE	EXISTING ROAD WIDTH (W) (FT)	ROAD SURFACE	LIMITS OF DISTURBANCE WIDTH (L) (FT)
AR-067	0+00 - 0+21	N/A	GRASS	APRON




APPROVALS

10/2018

AJD (MM)

MJD (MM)



EXISTING ROAD

1. THE CONTOURS AND IMAGERY SHOWN WERE PROVIDED BY PICTOMETRY, 2015. ADDITIONAL CONTOURS AND IMAGERY

PROPERTY LINES DEPICTED ON THIS PLAN ARE BASED ON GIS TAX MAP DATA AND RECTIFIED PROPERT NOT THE RESULT OF A BOUNDARY SURVEY. 4. WATERBODY INFORMATION PROVIDED BY AECOM 2015 THRU 2018.

	SUPPLEMENTED FROM PASDA.
2.	EXISTING FEATURE SURVEYED PERFORMED BY MOTT MACDONALD 2015 THRU 2018. ADDITIONAL FEATURES DIGITIZED
	FROM IMAGERY. ALL LOCATIONS ARE APPROXIMATE AND SHALL BE VERIFIED BY CONTRACTOR.

TURES DIGITIZED	
RTY LINES AND ARE	
XTT LINES AND ARE	

REFERENCE DRAWINGS		REVISIONS					PROJECT ENGINEER STAMP	
DWG. NO.	TITLE	NO.	REVISIONS	DATE	DRAWN	CK	APPR	
000-03-01-137	ALIGNMENT SHEET	Α	ISSUED FOR PADEP	10/2018	JL (MM)	AJD (MM)	MJD (MM)	
		В	REVISED FOR PADEP	10/2019	AJD (MM)	MMM (MM)	MJD (MM)	
		С	REVISED FOR PADEP	02/2020	AJD (MM)	JMF (MM)	MJD (MM)	

	PREPARED FOR	
Know what's below. Call before you dig.	Do	1
CLIENT APPROVAL		1
DATE		/

PARED FOR	
Pe	nnEast
	// PIPELINE

PENNEAST PIPELINE PROJECT SOIL EROSION AND SEDIMENT CONTROL PLAN ACCESS ROAD DETAIL

NORTHAMPTON COUNTY, PENNSYLVANIA

SCALE	DRAWING NO.	REVISION
AS NOTED	000-03-03-048.01	С