### **Hoff VC**

Lat/Long
Perkiomenville, PA 18074

Inquiry Number: 3232992.4

January 04, 2012

# **EDR** Historical Topographic Map Report



## **EDR Historical Topographic Map Report**

Environmental Data Resources, Inc.s (EDR) Historical Topographic Map Report is designed to assist professionals in evaluating potential liability on a target property resulting from past activities. EDRs Historical Topographic Map Report includes a search of a collection of public and private color historical topographic maps, dating back to the early 1900s.

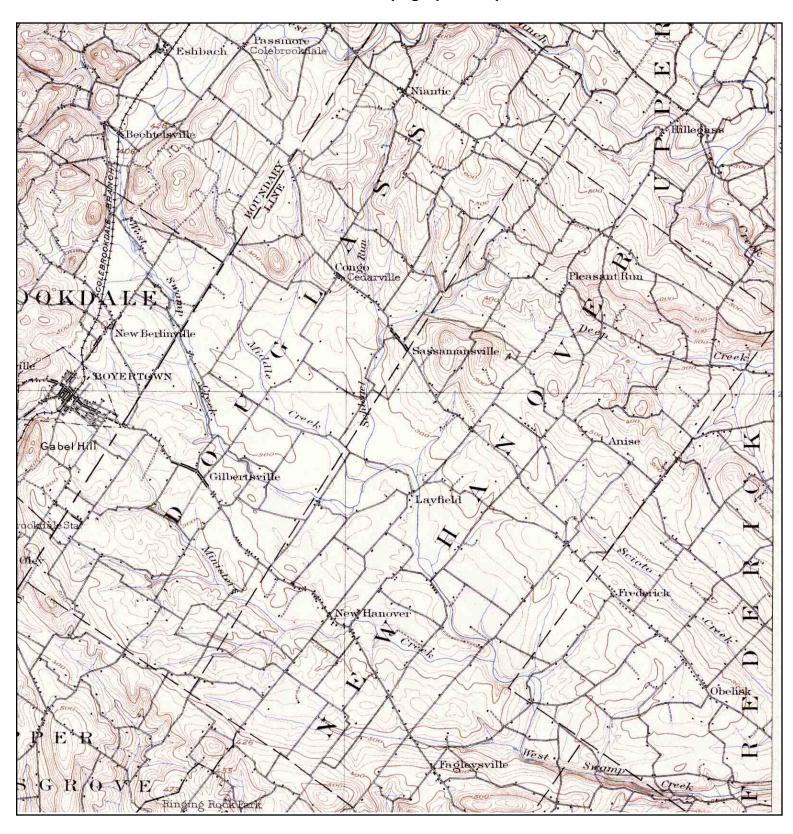
**Thank you for your business.**Please contact EDR at 1-800-352-0050 with any questions or comments.

#### **Disclaimer - Copyright and Trademark Notice**

This Report contains certain information obtained from a variety of public and other sources reasonably available to Environmental Data Resources, Inc. It cannot be concluded from this Report that coverage information for the target and surrounding properties does not exist from other sources. NO WARRANTY EXPRESSED OR IMPLIED, IS MADE WHATSOEVER IN CONNECTION WITH THIS REPORT. ENVIRONMENTAL DATA RESOURCES, INC. SPECIFICALLY DISCLAIMS THE MAKING OF ANY SUCH WARRANTIES, INCLUDING WITHOUT LIMITATION, MERCHANTABILITY OR FITNESS FOR A PARTICULAR USE OR PURPOSE. ALL RISK IS ASSUMED BY THE USER. IN NO EVENT SHALL ENVIRONMENTAL DATA RESOURCES, INC. BE LIABLE TO ANYONE, WHETHER ARISING OUT OF ERRORS OR OMISSIONS, NEGLIGENCE, ACCIDENT OR ANY OTHER CAUSE, FOR ANY LOSS OF DAMAGE, INCLUDING, WITHOUT LIMITATION, SPECIAL, INCIDENTAL, CONSEQUENTIAL, OR EXEMPLARY DAMAGES. ANY LIABILITY ON THE PART OF ENVIRONMENTAL DATA RESOURCES, INC. IS STRICTLY LIMITED TO A REFUND OF THE AMOUNT PAID FOR THIS REPORT. Purchaser accepts this Report AS IS. Any analyses, estimates, ratings, environmental risk levels or risk codes provided in this Report are provided for illustrative purposes only, and are not intended to provide, nor should they be interpreted as providing any facts regarding, or prediction or forecast of, any environmental risk for any property. Only a Phase I Environmental Site Assessment performed by an environmental professional can provide information regarding the environmental risk for any property. Additionally, the information provided in this Report is not to be construed as legal advice.

Copyright 2012 by Environmental Data Resources, Inc. All rights reserved. Reproduction in any media or format, in whole or in part, of any report or map of Environmental Data Resources, Inc., or its affiliates, is prohibited without prior written permission.

EDR and its logos (including Sanborn and Sanborn Map) are trademarks of Environmental Data Resources, Inc. or its affiliates. All other trademarks used herein are the property of their respective owners.



N A TARGET QUAD

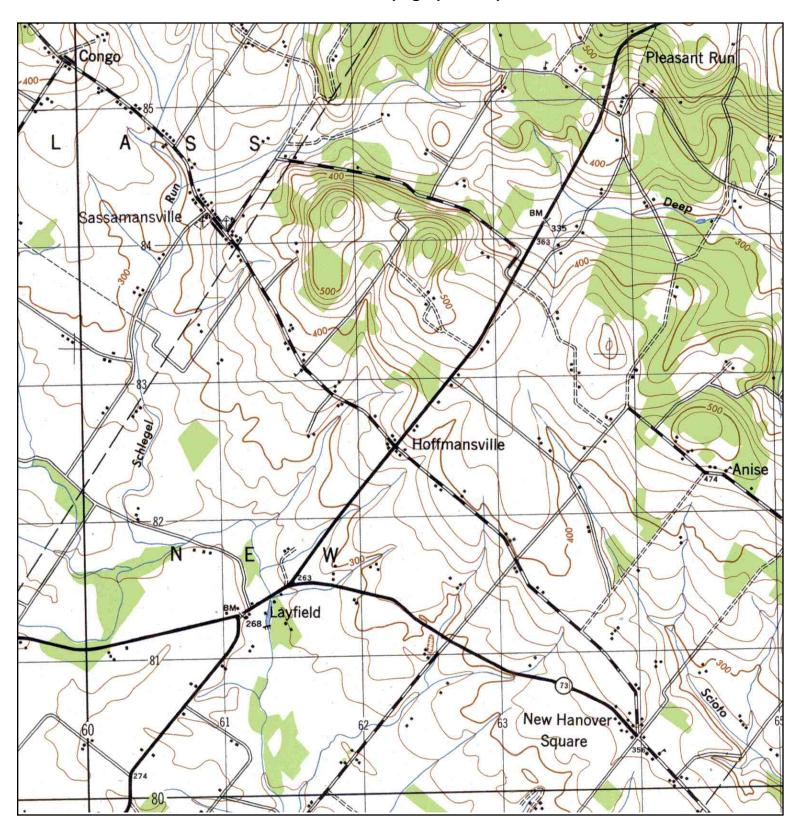
NAME: BOYERTOWN

MAP YEAR: 1902

SERIES: 15 SCALE: 1:62500 SITE NAME: Hoff VC ADDRESS: Lat/Long

Perkiomenville, PA 18074

LAT/LONG: 40.329 / -75.5568





TARGET QUAD

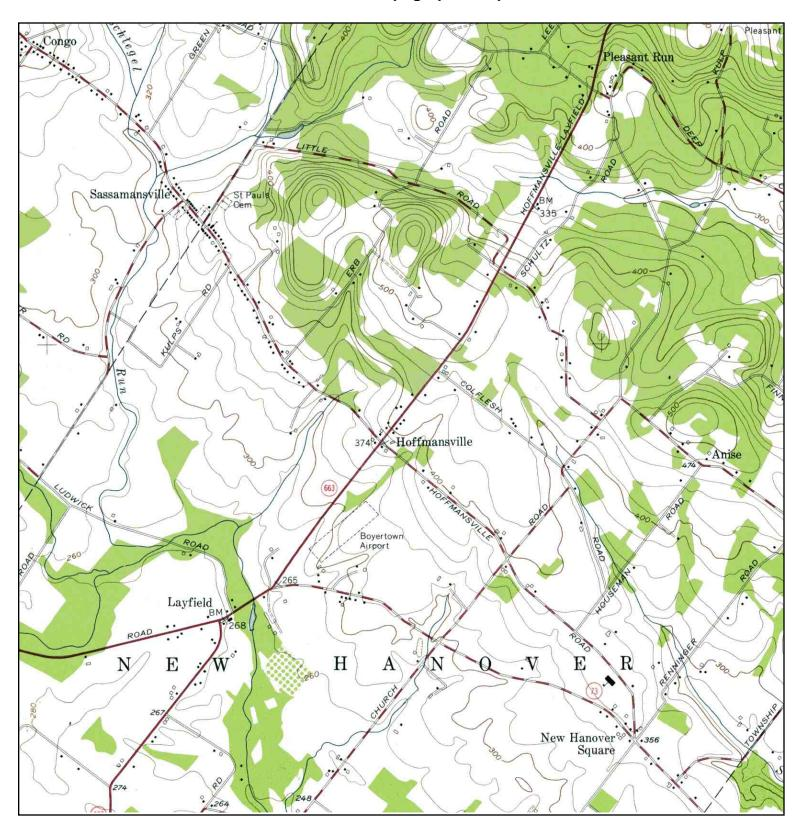
NAME: SASSAMANSVILLE

MAP YEAR: 1943

SERIES: 7.5 SCALE: 1:25000 SITE NAME: Hoff VC ADDRESS: Lat/Long

Perkiomenville, PA 18074

LAT/LONG: 40.329 / -75.5568





TARGET QUAD

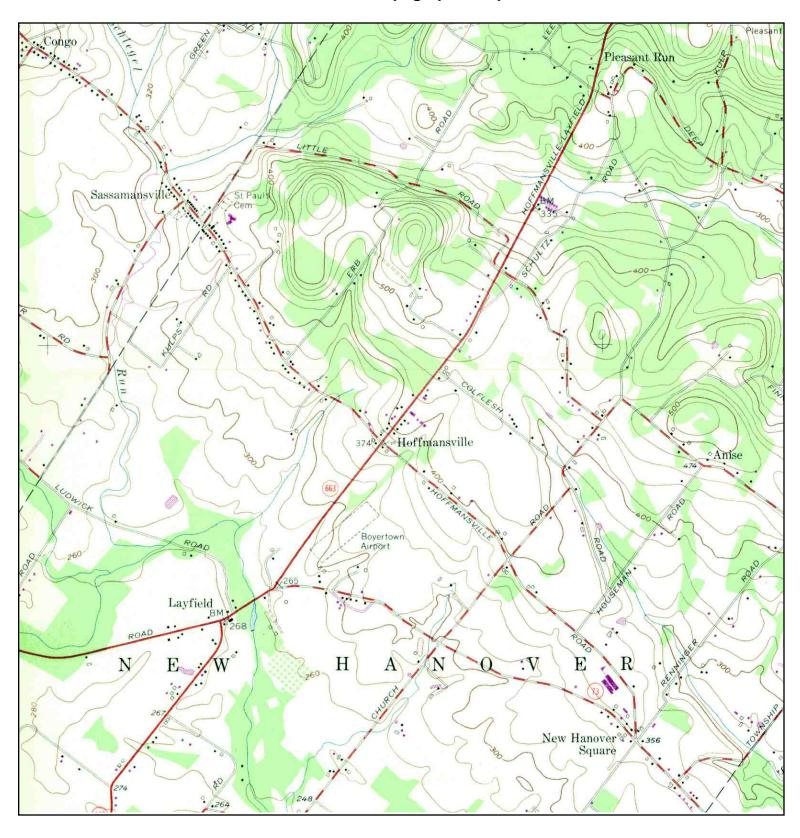
NAME: SASSAMANSVILLE

MAP YEAR: 1957

SERIES: 7.5 SCALE: 1:24000 SITE NAME: Hoff VC ADDRESS: Lat/Long

Perkiomenville, PA 18074

LAT/LONG: 40.329 / -75.5568





TARGET QUAD

NAME: SASSAMANSVILLE

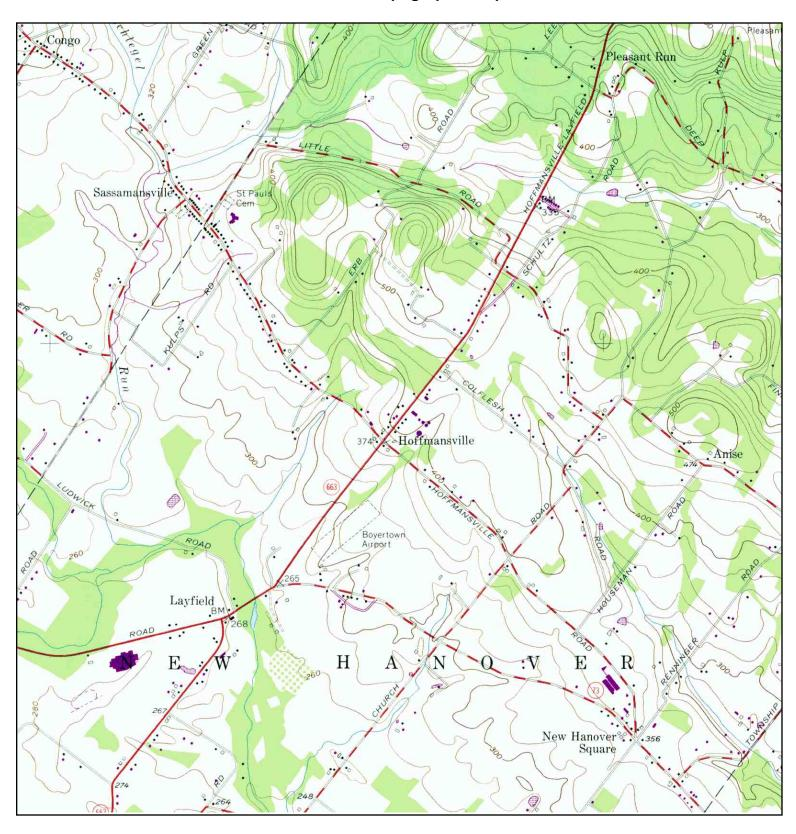
MAP YEAR: 1968

PHOTOREVISED FROM:1957

SERIES: 7.5 SCALE: 1:24000 SITE NAME: Hoff VC ADDRESS: Lat/Long

Perkiomenville, PA 18074

LAT/LONG: 40.329 / -75.5568





TARGET QUAD

NAME: SASSAMANSVILLE

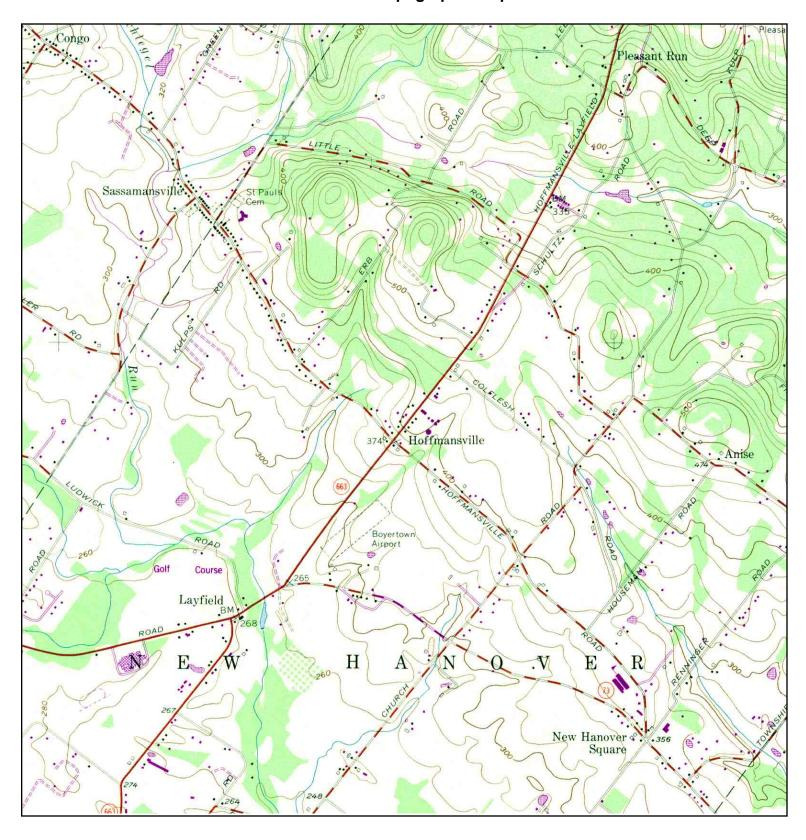
MAP YEAR: 1973

PHOTOREVISED FROM: 1957

SERIES: 7.5 SCALE: 1:24000 SITE NAME: Hoff VC ADDRESS: Lat/Long

DRESS: Lat/Long
Perkiomenville, PA 18074

LAT/LONG: 40.329 / -75.5568





TARGET QUAD

NAME: SASSAMANSVILLE

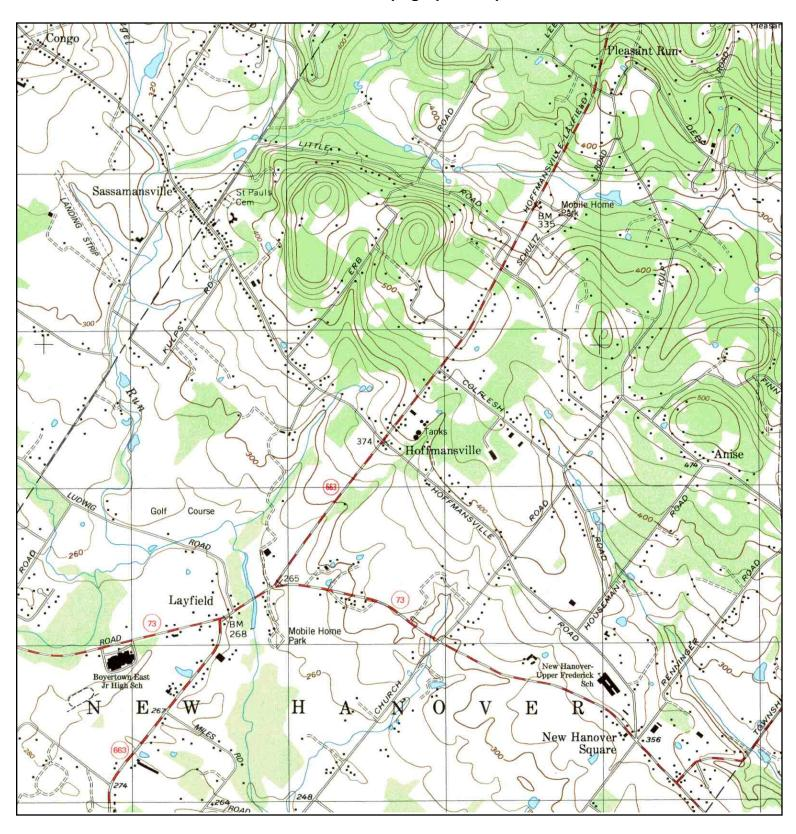
MAP YEAR: 1990

PHOTOREVISED FROM: 1957

SERIES: 7.5 SCALE: 1:24000 SITE NAME: Hoff VC ADDRESS: Lat/Long

DDRESS: Lat/Long
Perkiomenville, PA 18074

LAT/LONG: 40.329 / -75.5568





TARGET QUAD

NAME: SASSAMANSVILLE

MAP YEAR: 1999

SERIES: 7.5 SCALE: 1:24000 SITE NAME: Hoff VC ADDRESS: Lat/Long

Perkiomenville, PA 18074

LAT/LONG: 40.329 / -75.5568