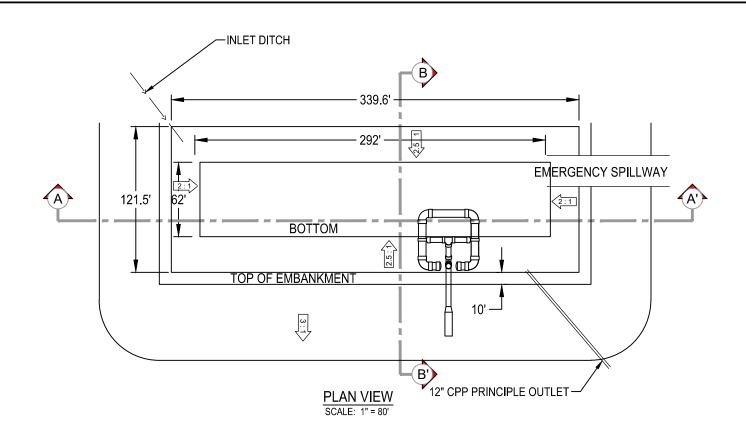
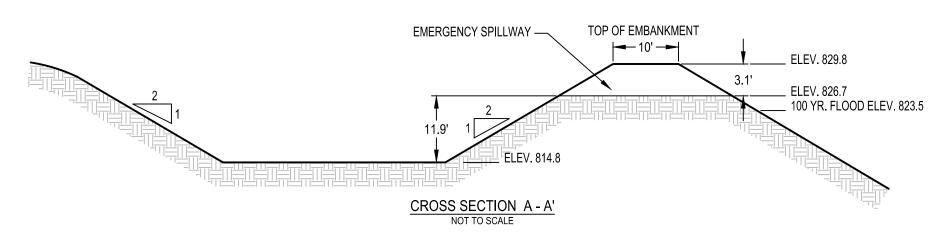
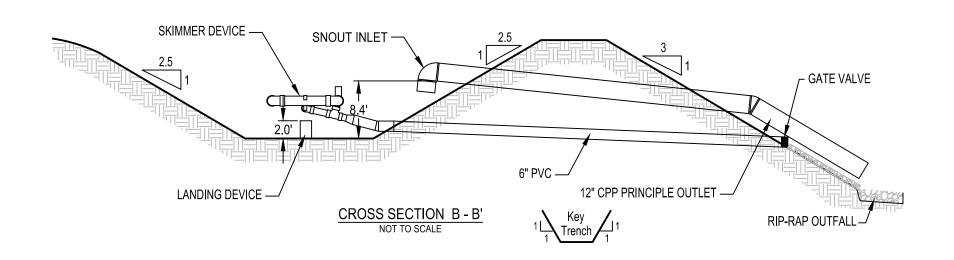


- 2. The angle between the pond bottom and skimmer arm pipe will be 45 degrees or less at the maximum pool elevation.
- 3. The outside embankment slope of the pond will be 3:1.
- 4. Skimmer is a 6" Faircloth Skimmer as shown on page 13-15.









4031 ALLPORT CUTOFF MORRISDALE, PA 16858

PHONE: (814) 342-7090 FAX: (814) 342-7099

EMAIL: INFO@GEOTECH-ENGINEERING.COM WEB SITE: WWW.GEOTECH-ENGINEERING.COM

Project Name:

MAGGIE LYNN UNDERGROUND MINE PERMIT NO. 63192001

Location:

Deemston Borough, Washington County, PA

Owner:

NEISWONGER CONSTRUCTION, INC.

Date: DECEMBER, 2021

Revised:

Project No: MAGGIE LYNN
Scale: AS SHOWN
Drawn By: RF

Checked By: CCP

© GeoTech Engineering, Inc Engineers, Surveyors & Geologists

Sheet Title:

POND P-I SPECIFICATIONS

Sheet Number:

1 OF 1

Pg 13-18