SUNOCO PIPELINE, L.P.

Pennsylvania Pipeline Project

Alternatives Analysis

Joint Permit Application for a

Pennsylvania Water Obstruction & Encroachment Permit and a U.S. Army Corps of Engineers Section 404 Permit Application

Revised March 2016



Table of Contents

1.0	Introduction	1
2.0	Evaluation of Alternatives	1
2.1	No-Action Alternative	1
2.2	Route Selection	3
2	2.2.1 Minor Route Variations	3
2	2.2.2 Major Route Alternatives	4
2.3	Construction Design1	6
3.0	References1	9

ALTERNATIVES ANALYSIS

1.0 INTRODUCTION

This Alternatives Analysis is being prepared as a part of Sunoco Pipeline's, L.P. (SPLP) Joint Permit Application for a Pennsylvania Water Obstruction and Encroachment Permit Application and USACE Section 404 Permit Application for the Pennsylvania Pipeline Project (Project). SPLP has been diligent in siting the Project to avoid, minimize, and mitigate adverse effects to environmental resources located along the approximately 300-mile route.

2.0 EVALUATION OF ALTERNATIVES

During the development and siting of the proposed Project, SPLP considered a number of different alternatives including the No-Action as well as alternate routes and construction design methods. While it is impractical to document all the actions taken by SPLP to avoid/minimize impacts on a project of this size, the intent of this report is to provide a summary of the major actions SPLP has taken to accomplish this goal. Specifically, the following sections describe the No-Action alternative analysis, highlight some of the minor/major route variations, and construction methods incorporated into the Project.

2.1 NO-ACTION ALTERNATIVE

The No-Action Alternative considers the potential benefits and adverse impacts if the Project were not constructed. If the Project were not constructed, one potential benefit would be the absence of environmental impacts associated with construction and operation of the Project; however, the local communities/markets in need of the natural gas liquids (NGLs) that would no longer be provided would be adversely impacted. Specifically, the purpose/need of the Project to transport low cost Marcellus Shale production to markets locally and domestically in the U.S. and to international markets would not be met. Consequently, the No-Action Alternative would likely require the use of other energy sources to satisfy the growing energy demand that would not be met by the Project. Accordingly, customers in those markets would have fewer available and likely more expensive options for obtaining natural gas supplies in the near future.

According to the Energy Information Administration's (EIA) Annual Energy Outlook 2015 (AEO 2015), energy consumption is projected to grow through 2040 even with increases in energy conservation and energy efficiency (EIA 2015). This is evident in the natural gas industry, where domestic consumption increased 2.8 percent from 2013 to 2014, to 73.6 billion cubic feet per day (Bcfd). Within Pennsylvania alone, natural gas consumption increased from 706.2 Bcfd in 1997 to 1,090 Bcfd in 2013, with dramatic usage coming from the electric generation sector. Due to the increasing demands for energy and abundant supply of natural gas, natural gas consumption is forecast to continue to increase, adding to the rapid growth and expansion of natural gas drilling and production currently in occurrence. NGLs are related to natural gas as they are produced with natural gas in Marcellus shale (and other formation) and extracted via the same wells. Unfortunately, despite the vast increases in natural gas production, the lack of distribution

infrastructure has constrained the natural gas and NGL markets. These constraints have caused many portions of eastern Pennsylvania and New England to be affected by volatile natural gas prices, particularly during cold snaps in the winter heating season. The spikes in price mostly result from insufficient pipeline capacity to transport natural gas and NGL supplies to those markets where it is mostly needed. As such, the Pennsylvania Public Utilities Commission (PA PUC) has indicated that additional pipelines could help remove these constraints and stabilize regional markets, and would help move the vastly increased Marcellus Shale gas production to consumers (PA PUC 2015).

Currently, NGLs are being hauled by truck and rail to the Sunoco Marcus Hook facility for processing, storage, and distribution. Under the No Action Alternative, large quantities of NGLs would continue to be shipped long distances from Marcellus production areas to SPLP's Marcus Hook facility by truck and rail. By contrast, pipelines are considered to be a safer, more efficient mode of transport for many types of substances, including natural gas and NGLs. Alternatively, other pipeline projects may be proposed and constructed, and the associated environmental impacts would be necessary because existing infrastructure is currently not sufficient to provide firm transportation service for the large volumes required to alleviate supply shortages in eastern Pennsylvania and nearby markets in New England, as well as other areas. Nonetheless, assuming business-as-usual trends continue (i.e. current growth rates, world oil prices, and resource assumptions), the AEO2015 forecasts in its Reference Case scenario that liquid fuels, including NGLs, will continue to be imported (EIA 2015).¹ For the reasons discussed above, the No-Action Alternative would not fulfill the purpose or objectives of the Project and was not selected.

¹ Due to the uncertainties inherent in energy market projections, the AEO 2015 indicates that the Reference case result should not be viewed in isolation; however for purposes of this Alternatives Analysis, the NGL import forecast is based on the Reference Case (business-as-usual) scenario as the No Action Alternative represents baseline levels against which the Project can be compared.

2.2 **ROUTE SELECTION**

SPLP has co-located the Project with an existing right-of-way (ROW) for the majority of the route. This is a major means for avoiding new impacts to sensitive resources (i.e., forested wetlands) and for minimizing environmental impacts for the entire Project. In addition to this major routing decision, SPLP has implemented a number of other route variations, both minor and major, to further reduce the environmental impacts associated with the Project. The following sections provide an overview of just a few of these variations across the different counties traversed by the Project.

2.2.1 Minor Route Variations

SPLP evaluated numerous minor route variations along the original proposed route in response to engineering and environmental constraints identified during the initial/early planning and design process, during field surveys, and coordination regarding other issues of concern (i.e. land use impacts, permanent easement acquisitions, and overall Project costs). A large number of these variations were specifically developed to reduce impacts in environmentally sensitive areas such as wetlands and streams, cultural/historical significant resources, and threatened/endangered species habitats or those habitats for species of concern.

Existing publicly available data, including aerial photography, topographic maps, National Wetland Inventory ("NWI") maps, USGS quadrangle maps, and parcel maps/attributes were incorporated into a project specific geographic information system (GIS) geo-database used for initial analysis of each route variation. Where feasible, landowners were contacted to survey properties and discuss potential easements. In addition, field surveys were conducted to evaluate further routing opportunities. The intent was to identify an environmentally sound, technically feasible, and cost-effective pipeline route for the transportation of NGLs.

In order to provide a few examples of the minor route variations evaluated and incorporated into the Project, one route variation for each County is described below (Table 1). Note that Alleghany and Juniata counties did not involve any route variations. Through the incorporation of the minor route variations presented below, potential impacts to aquatic resources including wetlands and streams, threatened/endangered or species of concern, and cultural resources were reduced.

Variation Number	County	Figure Reference	Variation Description	Status	
1	Washington	Figure 1	The original proposed ROW paralleled a stream bed; this variation proposes to move the ROW outside of the stream.	Incorporated	
2	Westmoreland	Figure 2	The proposed ROW was moved slightly to the south to avoid forested wetlands.	Incorporated	
3	Indiana	Figure 3	This change in ROW proposes to cross existing pipelines at a 90–degree angle, south of existing previously disturbed ROW, and to move away from a cemetery.	Incorporated	
4	Cambria	Figure 4	This change in ROW is proposed to move away from mining lands and operations and to reduce the chance for encroachment into TE Products lines and station.	Incorporated	
5	Blair	Figure 5	This variation is proposed to move the ROW 25 feet from timber rattlesnake dens that have been confirmed.	Incorporated	
6	Huntingdon	Figure 6	This variation is proposed at the request of the landowner and to avoid paralleling down the middle of a stream.	Incorporated	
7	Perry	Figure 7	This variation is proposed to move the ROW from timber rattlesnake dens that have been confirmed.	Incorporated	
8	Cumberland	Figure 8	This variation moves the ROW away from identified wetlands and power lines in the area.	Incorporated	
9	York	Figure 9	This variation moves the proposed ROW to the north to avoid and reduce impacts to forested wetlands.	Incorporated	
10	Dauphin	Figure 10	This variation allows a more direct HDD across Highway 283 and avoids impacts to identified wetlands and streams.	Incorporated	
11	Lebanon	Figure 11	This variation moves the ROW away from identified wetland areas.	Incorporated	
12	Berks	Figure 12	This variation reroutes the ROW north to avoid potential impacts to wetland areas and a pond.	Incorporated	
13	Chester	Figure 13	This route variation allows for an improved pipeline ROW drill profile, allowing for an easier HDD through an environmentally sensitive area.	Incorporated	

Table 1 Minor Route Variations Evaluated

Variation Number	County	Figure Reference	Variation Description	Status
14	Delaware	Figure 14	This ROW avoids a space-constrained area between the waste treatment plant and river bed, as well as wetland areas.	Incorporated
15	15 Lancaster Figure 15 that includes		This ROW variation avoids a heavily congested route that includes various structures/uses such as a parking lot, a cemetery, gas pumps, existing pipelines, a pond, and home.	Incorporated
16	Westmoreland	Figure 16	This ROW variation avoids a series of wetland complexes, a pond, and an identified hazardous waste site.	Incorporated

<u>Route Variation 1</u>: Located in Washington County, this approximately 0.28-mile route variation moves the pipeline centerline in a south/southeasterly direction to avoid and minimize potential impacts to streams and wetlands before heading northeast to connect to the original proposed pipeline route.

Figure 1: Route Variation 1



Note: green = original route; orange = alternate proposed route; blue = aquatic resources (shaded blue = wetlands; blue line = streams)

<u>Route Variation 2</u>: Located in Westmoreland County, this approximately 0.27-mile <u>r</u>oute variation moves the centerline of the pipeline approximately 70 feet south around the bend to avoid emergent and forested wetlands until it can connect back to the proposed route. This variation was developed specifically to avoid clearing forested wetlands.

Figure 2: Route Variation 2



Note: purple = original route; orange = proposed alternate route; blue and pink = aquatic resources (shaded blue = emergent wetlands; shaded pink = forested wetlands; blue line = streams)

<u>Route Variation 3:</u> Located in Indiana County, this approximately 0.24-mile route variation moves the centerline of the pipeline south approximately 150 feet from the original proposed route and away from Bethel cemetery in the north.

Figure 3: Route Variation 3



Note: green = original route; dark purple = proposed alternate route; yellow = existing pipelines

Route Variation 4: Located in Cambria County, this approximately 1.63-mile route variation moves the centerline of the pipeline from the proposed route by curving northeast to parallel the southern side of Route 22 and dipping southwest to parallel Level Road until it reconnects with the proposed route. This route variation avoids mining operations, existing pipelines/stations, and aquatic resources including wetlands and streams.

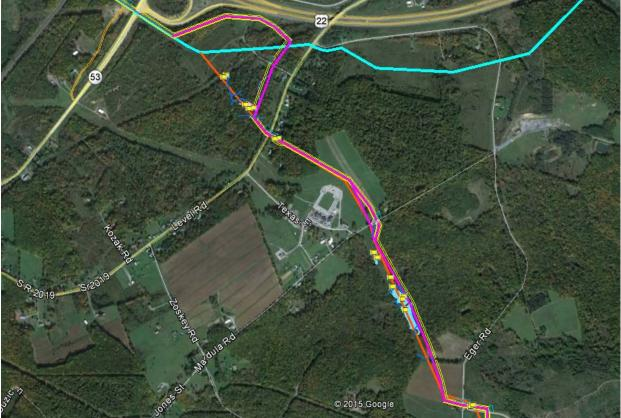
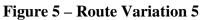


Figure 4: Route Variation 4

Note: orange = original route; dark purple = proposed alternate route;

<u>Route Variation 5:</u> Located in Blair County, this approximately 0.18-mile route variation was developed to avoid the presence of confirmed timber rattlesnake (*Crotalus horridus*) dens the area. Timber rattlesnakes are protected by the Pennsylvania Fish and Boat Commission and damages to den areas are prohibited. As such, SPLP determined that moving the centerline of the pipeline ROW 25 feet to the north, would meet the needs of the Project and minimizes impacts to protected species.





Note: purple = original route; orange = proposed alternate route; shaded red = rattlesnake den areas

Route Variation 6: Located in Huntingdon County, this approximately 0.71-mile route variation was developed to avoid impacts to landowners as well as streams and several wetlands in the area. The route variation moves the centerline of the pipeline from the original proposed route approximately 200 feet south until it can reconnect with the proposed route to the northeast, approximately 1,200 feet past Smith Valley Road.



Figure 6: Route Variation 6

Note: purple = original route; orange = proposed alternate route; shaded blue = wetlands;

<u>Route Variation 7</u>: Located in Perry County, this approximately 0.11-mile route variation moves the centerline of the pipelines southeast 25 feet from the original proposed route to avoid a State protected timber rattlesnake den area.

Figure 7 – Route Variation 7



Note: green = original route; orange = proposed alternate route; shaded red = rattlesnake den area

<u>Route Variation 8:</u> Located in Cumberland County, this approximately 0.65-mile route variation moves the centerline of the pipelines from the original proposed route to avoid impacts to wetlands, streams, and power lines that were identified in the area.

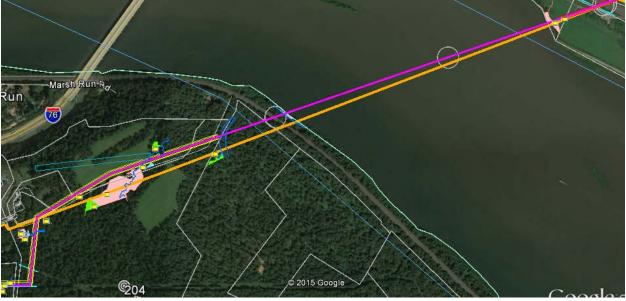


Figure 8 – Route Variation 8

Note: green = original route; purple = proposed alternate route; shaded blue = wetlands

<u>Route Variation 9</u>: Located in York County, this approximately 1.83-mile route variation moves the centerline of the pipelines northeast approximately 1,200 feet from the original proposed route to avoid forested wetlands, and thus, reduces impacts on forested wetlands.

Figure 9: Route Variation 9



Note: orange = original route; purple = proposed alternate route; shaded pink = forested wetland

<u>Route Variation 10</u>: Located in Dauphin County, this approximately 0.21-mile route variation moves the centerline of the pipelines slightly south from the original proposed route to avoid a forested wetland and stream (on the east side of the Highway 283) and to allow for a more direct straight line HDD across Highway 283.



Figure 10: Route Variation 10

Note: light blue/green = original route; purple = proposed alternate route; shaded pink = forested wetlands

<u>Route Variation 11:</u> Located in Lebanon County, this approximately 2.67-mile route variation moves the centerline of the pipelines from the original proposed route (in light blue) approximately 3,500 feet southeast to avoid several streams and wetlands, as well as a cemetery.

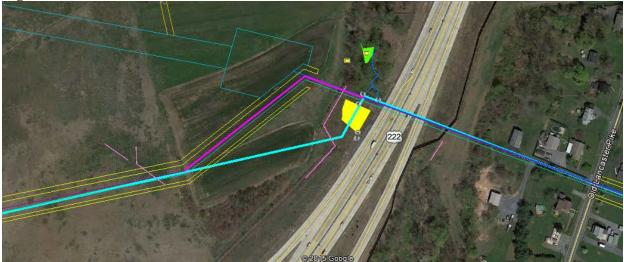
Figure 11: Route Variation 11



Note: light blue = original route; pink = proposed alternate route; shaded blue/pink = wetlands

<u>Route Variation 12</u>: Located in Berks County, this approximately 0.13-mile route variation moves the centerline of the pipelines northeast from the original proposed route before it crosses Highway 222 avoiding impacts to a wetland/pond and stream.

Figure 12: Route Variation 12



Note: light blue = original route; purple = proposed alternate route

<u>Route Variation 13</u>: Located in Chester County, this approximately 0.46-mile route variation moves the centerline of the pipelines south from the original proposed route to reduce impacts to forested wetlands, streams, and the Marsh Creek Reservoir. In addition, this variation allows SPLP to maintain a direct drill profile.

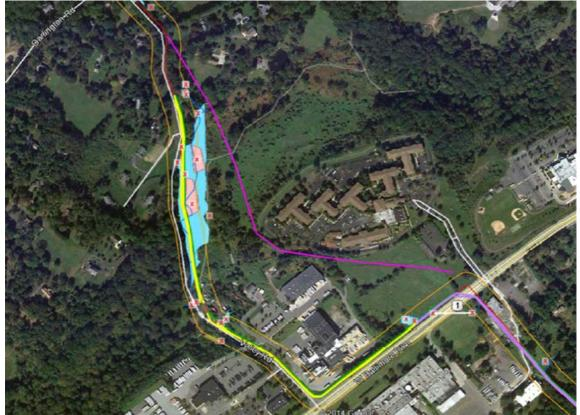




Note: dark blue = Buckeye Pipeline; purple = Enterprise Pipeline; red = Texas Eastern Pipeline; light blue = original route; orange = proposed alternate route; shaded blue/pink = wetlands

<u>Route Variation 14</u>: Located in Delaware County, this approximately 0.58-mile route variation moves the centerline of the pipelines southeast from the original proposed route to avoid limited space between the waste treatment plant and the river bed, and also to avoid wetland areas.

Figure 14: Route Variation 14



Note: yellow = original route; purple = proposed alternate route; blue- and pink-shaded areas = emergent and forested wetlands

Route Variation 15: Located in Lancaster County, this approximately 0.08-mile route variation moves the centerline of the pipelines south in a 90 degree angle along the edge of a farm field to avoid a cemetery, gas pumps, existing lines, pond, and residence.

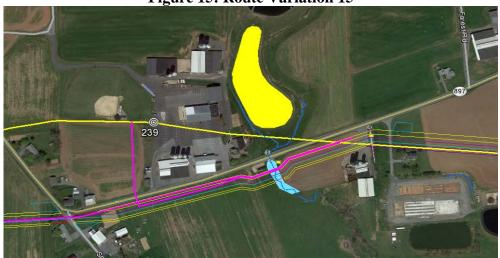


Figure 15: Route Variation 15

Note: yellow = original route; pink = proposed alternate route

<u>Route Variation 16</u>: Located in Westmoreland County, this approximately 1.3-mile reroute variation moves the centerline of the pipelines south paralleling Livermore Road before reconnecting back to the pipeline off Westinghouse Road. This reroute avoids several large wetland complexes, a pond, and avoids an identified hazardous waste site.

Figure 16: Route Variation 16



Note: green = original route, orange = proposed alternate reroute

2.2.2 Major Route Alternatives

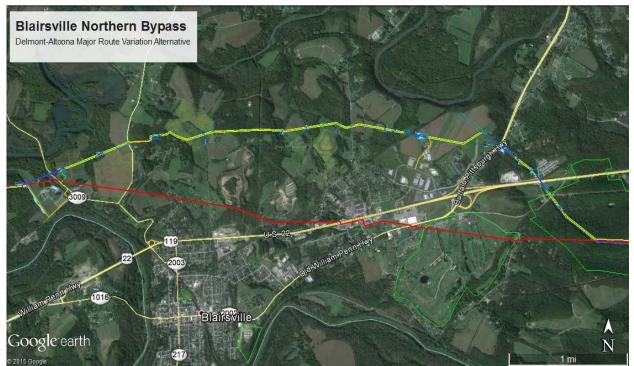
Similar to the minor route variations, SPLP also identified, evaluated, and incorporated a number of Major Route Alternatives in order to avoid or reduce impacts on environmentally sensitive resources, such as large population centers, scenic areas, wildlife management areas, or cultural/historically significant resources crossed by the proposed Project. The Major Route Alternatives do not change the origin and delivery point of the Project, but did involve a concerted effort to identify alternative routes that would satisfy the Project objectives and minimize environmental impacts and/or improve public health and safety. When compared to minor route variations, these major reroutes were lengthier in distance and varied relatively significantly from the original proposed route. Following the initial evaluation, the proposed major route alternative was further evaluated in terms of potential engineering and landowner considerations.

Two of the major route alternatives evaluated and ultimately incorporated were reroutes around the Borough of Blairsville, in Indiana County and around the heavily developed and populated area of Altoona—specifically between the Borough of Cresson, Cambria County and the Township of Frankstown Township in Blair County. These two major route alternatives were sited to primarily parallel an existing ROW to avoid/reduce impacts to the extent possible. However, after further evaluation, it was determined that a reroute was necessary.

Blairsville Northern Bypass

The Blairsville Northern Bypass shifts the Project alignment north of the Borough of Blairsville (Figure 17). This alternative is approximately 5.5 miles long, and would result in a 0.5 mile increase in pipeline length. This route alternative would avoid a highly developed area including residential, commercial, and recreational uses (i.e. Chestnut Ridge Golf Course, etc.). As such, potential land use and recreational impacts were avoided.

Figure 17: Blairsville Northern Bypass



Note: red = original proposed route; yellow = proposed alternate route

Cresson-Altoona Southern Bypass

The Cresson-Altoona Southern Bypass (approximately 20 miles), traverses south of the Borough of Cresson, continues southeast through State Game Lands 198, and then heads east/northeast to connect to the original proposed route near Frankstown Township (Figure 18). This major route alternative avoids the heavily developed City of Altoona and the Allegheny Portage Railroad National Historic Site, a site marked historical by the Pennsylvania Historical and Museum Commission (PHMC) on April 1, 1947, and a designated National Historic Landmark (NHL) listed in the U.S. National Register of Historic Places on December 29, 1962. Incorporation of this major route alternative avoided potentially significant environmental impacts to the City of Altoona, and specifically to cultural/historic resources in the area.

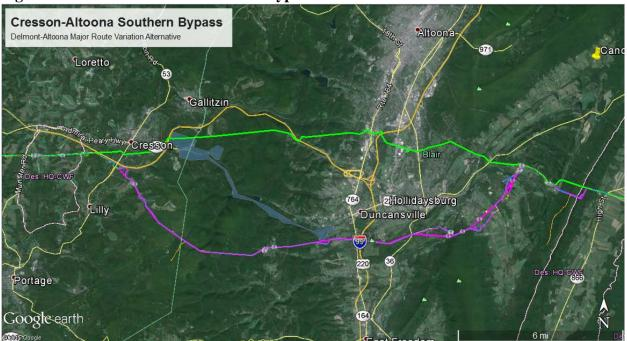


Figure 18: Cresson-Altoona Southern Bypass

Note: green = original proposed route; pink/purple = proposed alternate route; blue gray shaded area = Allegheny Portage Railroad Historic Site/Property

2.3 CONSTRUCTION DESIGN

During preliminary Project planning and design, SPLP evaluated alternative pipeline construction methods in sensitive areas including water resources (i.e. wetlands and streams), threatened/endangered species habitat, and cultural resources. One of the primary construction design alternatives implemented to avoid and reduce environmental (wetland/stream) impacts is the reduction of the construction ROW through these sensitive areas. Instead of continuing through the wetlands/streams with the 75-foot-wide construction ROW, SPLP has narrowed the construction ROW to 50 feet for all wetland/stream crossings thus minimizing temporary impacts to wetlands/streams during construction.

Another major construction alternative implemented by SPLP to avoid and minimize environmental impacts, is the horizontal directional drill (HDD) method at areas of unique sensitivity (i.e., bog turtle habitat, rare plant populations, large rivers or reservoirs, forested wetlands, and cultural resource sites). Without HDD, typical construction methods through these areas would involve conventional pipeline trenching (i.e. open cut trenching) construction methods, resulting in significant impacts. Specifically, conventional construction throughout the entire Project length would have required clearing, grading, and the excavation and disturbance of approximately 100 acres of wetlands and approximately 87,000 feet of stream crossings (linear length of stream in construction ROW). In comparison, with the currently proposed locations of HDD construction, impacts have been reduced to approximately 39 acres of wetlands and approximately 55,000 feet of stream crossings. Consequently, the alternative HDD construction method has reduced impacts by approximately 61 acres to wetlands and 32,000 feet to streams (Table 2). Based on these reduced impacts to wetland/stream resources, the overall Project will result in fewer biological impacts, decreased disturbance to soils, decreased erosion sedimentation and runoff and water quality, and less recreational impacts. As such, SPLP has agreed to employ HDD construction methods at certain wetland and stream crossings, where feasible and necessary.

	Open Cut T	renching Alternative	Proposed Project (Reduced ROW and HDD Method)	
County	Wetland Impacts (Total Acreage)	Stream Impacts (Total Lengths)	Wetland Impacts (Total Acreage)	Stream Impacts (Total Lengths)
Washington	0.39	4,127	0.53	2,471
Allegheny	0.58	2,587	0.36	1,533
Westmoreland	13.08	12,887	3.45	7,503
Indiana	2.41	5,147	1.49	4,742
Cambria	10.65	9,416	4.90	6,181
Blair	2.34	1,227	3.33	2,883
Huntingdon	7.49	9,465	3.52	7,558
Juniata	0.41	3,070	0.25	2,222
Perry	4.76	2,723	1.29	2,132
Cumberland	12.59	8,565	7.22	5,566
York	0.96	1,107	0.40	1,231
Dauphin	6.98	4,986	1.84	2,079
Lebanon	4.27	3,565	1.19	2,161
Lancaster	10.65	2,753	1.89	863
Berks	8.08	5,812	2.38	2,694
Chester	11.79	6,061	3.75	2,001

Table 2 – Wetland and Stream Impacts

	Open Cut Trenching Alternative		Proposed Project (Reduced ROW and HDD Method)	
County	Wetland Impacts (Total Acreage)	Stream Impacts (Total Lengths)	Wetland Impacts (Total Acreage)	Stream Impacts (Total Lengths)
Delaware	2.59	3,443	1.32	1,391
Totals	100.02	86,941	39.12	55,211

3.0 **REFERENCES**

EIA 2014. Energy Information Administration, EIA Natural Gas Consumption by End Use, December 2014; Available online at: <u>http://www.eia.gov</u>.

EIA 2015. U.S. Energy Information Administration, Annual Energy Outlook 2015 with projections to 2040; DOE/EIA 0383 (2015); April 2015. Available online at: http://www.eia.gov/forecasts/aeo/pdf/0383(2015).pdf

PA PUC 2015. Pennsylvania Public Utility Commission. Pennsylvania 2014 Gas Outlook Report. June 2015. Available online at: <u>http://www.puc.state.pa.us/NaturalGas/pdf/Gas_Outlook_Report-2014.pdf</u>