



Denise Coleman, State Conservationist, Pennsylvania NRCS 2022 Conservation District and PA Agency Ag Meeting Natural Resources Conservation Service



NRCS Contributions to the Chesapeake Bay Watershed

Between 2013 and 2020, NRCS has written conservation plans on over 2.62 million acres and implemented:

- 3.2 million acres of conservation that improves water quality
- 2.29 million acres of conservation on cropland that improves soil health
- 393,000 acres of conservation that restore and improve fish and wildlife habitat

Since the 2018 Farm Bill was passed, between 2018 and 2020 NRCS implemented:

- 1.26 million acres of conservation that improves water quality- That's the size of Grand Canyon National Park.
- 917,000 acres of conservation on cropland that improves soil health.
- 145,000 acres of conservation that restore and improve fish and wildlife habitat.

Natural Resources Conservation Service





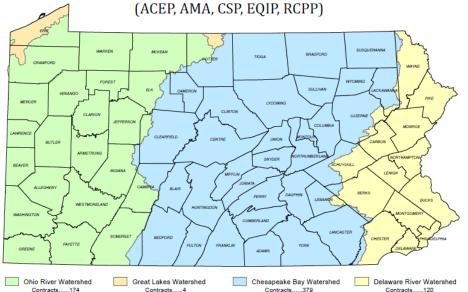
NRCS in the Bay – Pennsylvania Conservation

- Funding across ACEP, AMA, CSP, EQIP, and RCPP
 - 2018 \$22.9 Mil (Statewide); \$14.5 Mil (CB) 63% of total funding
 - 2019 \$33.4 Mil (Statewide); \$22.8 Mil (CB) 68% of total funding
 - 2020 \$31.2 Mil (Statewide); \$20.2 Mil (CB) 65% of total funding
 - 2021 \$32.4 Mil (Statewide); \$21.5 Mil (CB) 66% of total funding

Acres......27,995

Dollars......\$6.0 million

 PA is obligating an average of \$19.8 Million/ year in the Bay alone, excluding easements



Dollars \$20.0 million

Dollars.....\$4.9 millior

Dollars \$341,653


Natural Resources Conservation Service

nrcs.usda.gov/

Chesapeake Bay = Blue



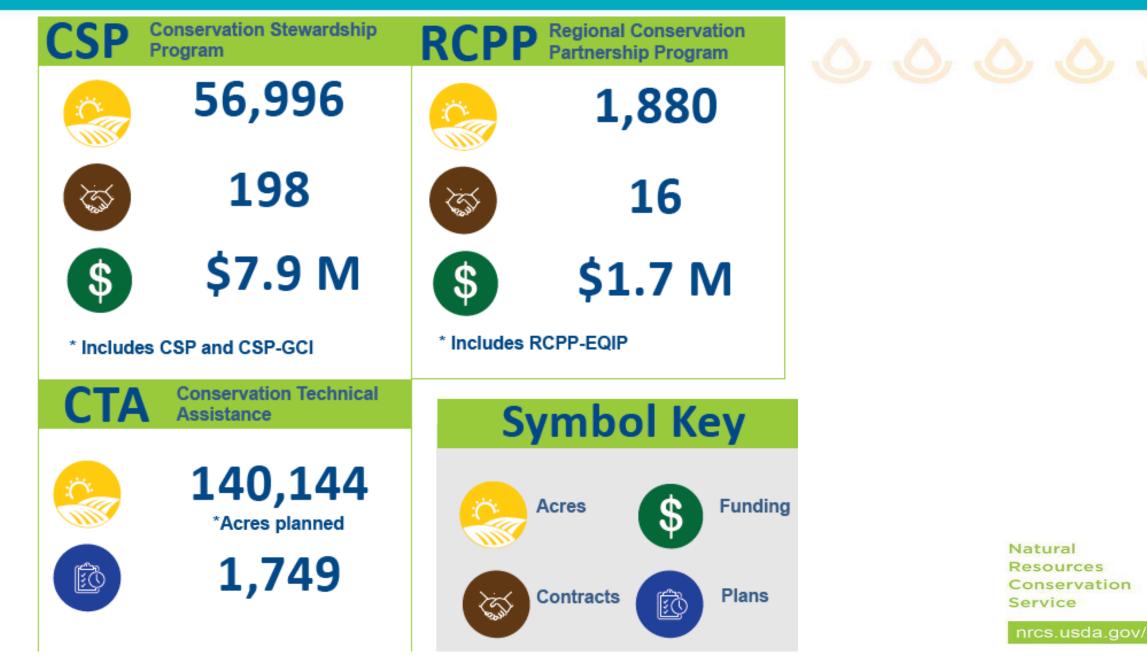
PENNSYLVANIA NRCS FY 2021 INVESTMENTS ON PRIVATE WORKING LANDS



Natural Resources Conservation Service

0





INITIATIVES



Natural Resources Conservation Service





0000000

NATIONAL WATER QUALITY INITIATIVE (NWQI)

NRCS provides financial and technical assistance to farmers and forest landowners interested in improving water quality in priority watersheds with ag impaired streams through the National Water Quality Initiative (NWQI).

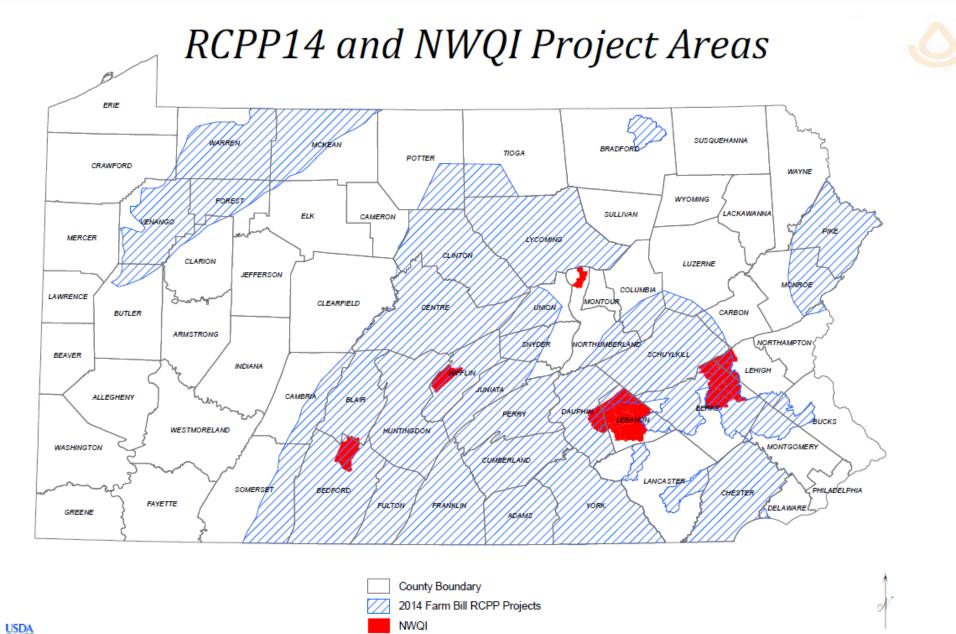
NWQI is currently being offered in the following Pennsylvania watersheds (because of the significant natural resource challenges they face):

- Warrior Run
- Beaver and Upper Yellow Creeks
- Upper Kishacoquillas Creek
- Swatara Creek
- Maiden Creek

Natural Resources Conservation Service







Natural Resources Conservation Service







REGIONAL CONSERVATION PARTNERSHIP PROGRAM

At the beginning of FY 2021 PA NRCS had four active RCPP Agreements. FY2021 was the first year of RCPP projects funded with the revised RCPP under the 2018 Farm Bill.

During FY2021 PA NRCS was awarded seven new RCPP projects. Of these seven new RCPP Projects, five were under agreement by the end of FY 2021. Two projects were still under negotiation.

The five new RCPP projects with agreements completed are shown on the next Natural Resources page.

Conservation Service







TABLE 6: NEW RCPP PROJECTS IN FY21

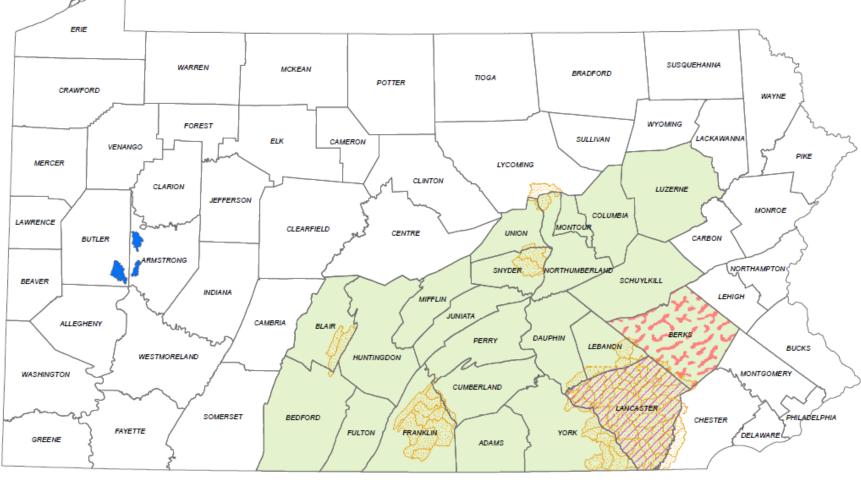
R	CPP Project	NRCS Funding	Partner Funding
1.	Kittatinny Ridge Conservation Landscape	\$9,928,571	\$38,982,500
2.	Lead Partner: Pennsylvania Department of Agriculture Ag BMP Implementation in the Chesapeake Bay	\$2,232,143	\$2,294,875
	Watershed		
3.	Lead Partner: Berks County Conservation District Buffalo Creek Watershed Conservation Alliance	\$1,169,618	\$1,163,815
L	Lead Partner: Audubon Society of Western Pennsylvania		
4.	<i>Lancaster's Common Agenda for Clean Water</i> Lead Partner: Conservation Foundation of Lancaster County	\$7,400,000	\$13,244,890
5.	<i>Turkey Hill Clean Water Partnership</i> Lead Partner: Alliance for the Chesapeake Bay	\$4,000,000	\$5,707,993

Natural Resources Conservation Service



2018 RCPP Projects





USDA

 Turkey Hill Clean Water # 2513
 Ag BMP Implementation #1934

 Lancaster Clean Water #2437
 Kittatinny Ridge #1847

 Buffalo Creek Watershed #2035
 County Boundary

Natural Resources Conservation Service

USDA United States Department of Agriculture

TOP CONSERVATION PRACTICES APPLIED

Practice	Count	Measurement		
Livestock				
Waste Storage	79	No		
Heavy-Use Area	337,550	SF		
Trails & Walkways	30,797	Ft		
Stream Crossings	53	No		
Fence	601,968	Ft		
Roof Runoff	482	No		
Prescribed Grazing	3,045	Ac		
Agronomic				
No-till	1,138	Ac		
Cover Crop	40,775	Ac		
Nutrient Management	32,847	Ac		
Soil Erosion				
Diversion	29,418	Ft		
Waterway	7,357	Ac		
Terrace	42,254	Ft		
Lined Outlet	61,868	Ft		
Buffers				
Herbaceous Buffer	25	Ac		
Forest Buffer	150	Ac		



Natural Resources Conservation Service

Coronavirus Agriculture Relief Payment (CARP) for Price Spikes in CY 2021 – 3/31/22

- Farmers faced/still facing extreme inflation costs for materials, resulting in a hesitation to sign new or implement existing contracts.
 - Those eligible practices completed in CY-2021 – 3/31/22 only included:
 - 367 Roofs and Covers;
 - 430 Irrigation Pipeline;
 - 443 Irrigation System, Surface and Sub-Surface;
 - 468 Lined Waterway or Outlet;
 - 516 Livestock Pipeline;
 - 575 Trails and Walkways;
 - 584 Chanel Bed Stabilization.



Natural Resources Conservation Service



Coronavirus Agriculture Relief Payment (CARP) for Price Spikes in CY 2021 – 3/31/22

- NRCS was able to respond with price adjustments for 7 practices, and completed CARP Modifications at the present time totaling \$1,634,984 as of 1/25/2022 in Pennsylvania.
- Deadline for these eligible practices to be completed in CY-2021 was originally 12/31/21. This deadline has now been extended until 3/31/22.



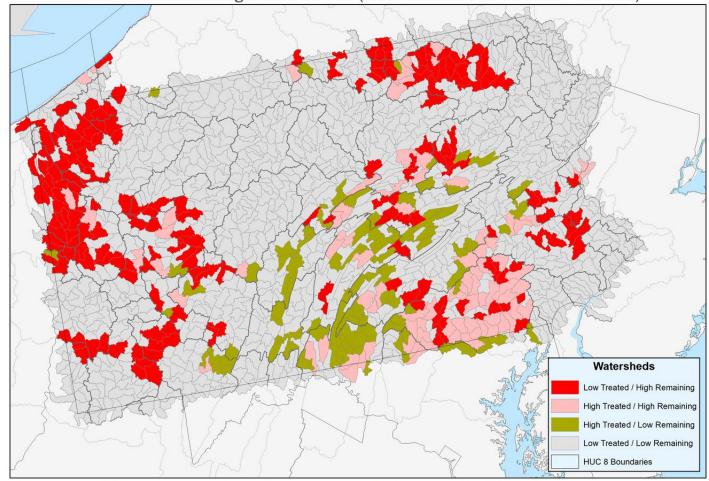
Natural Resources Conservation Service



00000000

80

Pennsylvania - CCBI Priority 1 Acres Treated and Acres Remaining To Be Treated for Nitrogen Surface Loss (After Treatment for FY 2005 - FY 2020)



Maps from Resource Inventory and Assessment Division (RIAD)

- Red area shows Low Treated/High Remaining areas
- Could be used to know where to target new or more outreach and conservation efforts


U.S. Department of Agriculture (USDA), Natural Resources Conservation Service (NRCS), Soil Science and Resource Assessment (SSRA), Resource Inventory & Assessment Division (RIAD), Beltsville, MD Data Source: 2020 NPAD, 2020 CCBI Model, 2020 SVI-cc, 2020 WBD Map ID: m14161_PA_RAD 0 20 40
Albers Equal Area Projection
January 2022

Natural Resources Conservation Service



00000000





Natural Resources Conservation Service

0



Contact Info:

Denise Coleman, State Conservationist Pennsylvania NRCS

Harrisburg State Office

Natural Resources Conservation Service

359 East Park Drive, Suite 2

Harrisburg, PA 17111



Natural Resources Conservation Service