

Northeast Regional Office CLEAN WATER PROGRAM

Application Type
Wastewater Type
Facility Type
SRSTP
Renewal
Sewage
SRSTP

NPDES PERMIT FACT SHEET INDIVIDUAL SFTF/SRSTP

Application No. PA0065081

APS ID 1017308

Authorization ID 1316017

Applicant Name	Ecklof, Theresa	_ Facility Name	Theresa Ecklof SRSTP	
Applicant Address	118 Whispering Acres Lane	Facility Address	118 Whispering Acres Lane	
	Wind Gap, PA 18091-9000	_	Wind Gap, PA 18091-9000	
Applicant Contact	Theresa Ecklof	_ Facility Contact	Theresa Ecklof	
Applicant Phone		Facility Phone		
Client ID	356733	Site ID	660772	
SIC Code	6514	Municipality	Bushkill Township	
SIC Description	Fin, Ins & Real Est - Dwelling Operators, Except Apartments	County	Northampton	
Date Application Rec	eived <u>May 19, 2020</u>	WQM Required	transferring	
Date Application Accepted May 19, 2020		WQM App. No.	WQG012217 T-2	

Summary of Review

The application is for a renewal and transfer of an NPDES permit for an existing discharge of treated Sewage from a single residence at 0.0004 MGD. The receiving stream, Unnamed Tributary of Bushkill Creek (EV (existing use)), is located in State Water Plan watershed 1-F and is classified for High Quality Waters - Cold Water Fishes, aquatic life, water supply and recreation. The discharge is not expected to affect public water supplies.

The original permit was issued to James Davis in 2006, the property has switched ownership at least one additional time since the original application. It is a 3-bedroom SRSTP consisting of an existing 500-gallon septic tank, aerobic tank, dosing tank, sand filter, and chlorinating tank.

The current SRSTP NPDES and WQM Permit templates will be utilized for this renewal and transfer.

Permit WQG012217 T-2 will be released with the final NPDES Permit PA0065081.

The NMS query "Violations – eFACTS – Open Violations for Client by Permit Number" was run. There are currently no open violations

The EPA Waiver is in effect.

Public Participation

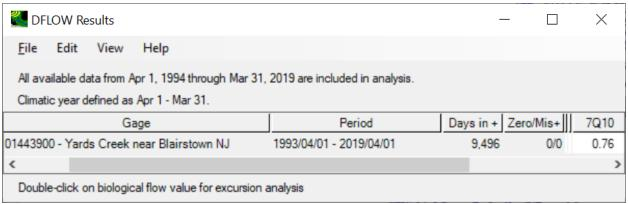
DEP will publish notice of the receipt of the NPDES permit application and a tentative decision to issue the individual NPDES permit in the *Pennsylvania Bulletin* in accordance with 25 Pa. Code § 92a.82. Upon publication in the *Pennsylvania Bulletin*, DEP will accept written comments from interested persons for a 30-day period (which may be extended for one additional

Approve	Deny	Signatures	Date	
Х		Berne / Feis		
		Bernard Feist, P.E. / Environmental Engineer	June 4, 2020	
Х		Amy M. Bellanca (signed) Amy M. Bellanca, P.E. / Environmental Engineer Manager	6-9-20	

Summary of Review
15-day period at DEP's discretion), which will be considered in making a final decision on the application. Any person may request or petition for a public hearing with respect to the application. A public hearing may be held if DEP determines that there is significant public interest in holding a hearing. If a hearing is held, notice of the hearing will be published in the <i>Pennsylvania Bulletin</i> at least 30 days prior to the hearing and in at least one newspaper of general circulation within the geographical area of the discharge.

Outfall No. 001		Design Flow (MGD)	.0004	
Latitude 40° 50′ 22.12"		Longitude	-75° 18' 40.32""	
Quad Name		Quad Code		
Wastewater Descrip	otion: Sewage Effluent			
	Unnamed Tributary of Bushkill			
Receiving Waters	Creek (EV (existing use))	_ Stream Code	04646	
NHD Com ID	26066418	_ RMI	4.324	
Drainage Area	0.32	Yield (cfs/mi ²)	0.14	
Q ₇₋₁₀ Flow (cfs)	.013	Q ₇₋₁₀ Basis	DFlow gage 01443900	
Elevation (ft)	710	Slope (ft/ft)		
Watershed No.	01F	_ Chapter 93 Class.	High Quality Waters - Cold Water Fishes	
Existing Use	EV(EXCEPTIONAL VALUE)	Existing Use Qualifier	RBP - Antidegradation	
Exceptions to Use		Exceptions to Criteria		
Assessment Status	Attaining Use(s) :aquatic life	e, water supply and recreation.		

USGS 01443900 Yards Creek near Blairstown NJ



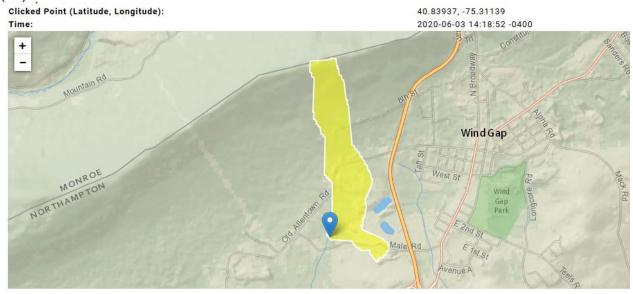
LOCATION.--Lat 40°58'50", long 75°02'21" referenced to North American Datum of 1983, Blairstown Township, Warren County, NJ, Hydrologic Unit 02040105, on left bank 100 ft upstream from bridge on Hainesburg-Mount Vernon Road (Walnut Valley Road), 1.4 mi downstream from Lower Yards Creek Reservoir, 2.2 mi northeast of Hainesburg, 2.4 mi upstream from mouth, and 4.2 mi west of Blairstown.

DRAINAGE AREA.--5.34 mi2.

PERIOD OF RECORD.--Continuous-record discharge station, October 1966 to current year.

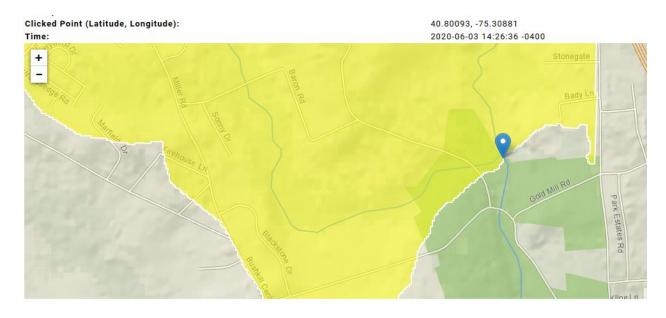
 $LFY = 0.76/5.34 = 0.14 \text{ cfs/mi}^2$

Out fall 001 at Trib 04646 To Bushkill Creek RMI: 4.324332 and Elevation 710 ft Q_{7-10} Flow (cfs) = 0.32 mi² * 0.14 cfs/mi² = 0.013



Basin Characteristics			
Parameter Code	Parameter Description	Value	Unit
DRNAREA	Area that drains to a point on a stream	0.32	square miles

RMI: 1.24 next8 Trib 04647 Elevation 536 ft



Basin Characteristics			
Parameter Code	Parameter Description	Value	Unit
DRNAREA	Area that drains to a point on a stream	8.86	square miles

Proposed Effluent Limitations and Monitoring Requirements

The limitations and monitoring requirements specified below are proposed for the draft permit, and reflect the most stringent limitations amongst technology, water quality and BPJ for an existing SRSTP. Instantaneous Maximum (IMAX) limits are determined using multipliers of 2 (conventional pollutants) or 2.5 (toxic pollutants). Sample frequencies and types are derived from the "NPDES Permit Writer's Manual" (362-0400-001), SOPs and/or BPJ.

	Effluent Limitations					Monitoring Requirements		
_Parameter	Mass Units (lbs/day)		Concentrations (mg/L)				Minimum ⁽²⁾	Required
	Average Monthly	Average Weekly	Minimum	Annual Average	Maximum	Instant. Maximum	Measurement Frequency	Sample Type
Flow (MGD)	Report Annl Avg	XXX	XXX	XXX	XXX	XXX	2/year	Estimate
pH (S.U.)	XXX	XXX	6.0 Inst Min	XXX	9.0 Daily Max	XXX	2/year	Grab
TRC	XXX	xxx	XXX	XXX	0.5 Daily Max	XXX	1/month	Grab
BOD5	XXX	XXX	XXX	10.0	XXX	20	2/year	Grab
TSS	XXX	XXX	XXX	10.0	XXX	20	2/year	Grab
Fecal Coliform (No./100 ml)	XXX	XXX	XXX	200	xxx	xxx	2/year	Grab

