

Monitoring Report

Summer 2002

Pennsylvania Department of Environmental Protection (717) 787-6827 www.dep.state.pa.us



PWRP Quick Facts '96 - '02

- *741 water obstruction & encroachment actions enrolled in the PWRP
 - These permits impacted 81.39 acres
 - The average encroachment is0.11 acres



PWRP Quick Facts '96 - '02

- *42 projects on the ground
 - 38 completed, totaling approximately 86.57 acres
 - 4 more sites currently under construction, due to be completed by end of 2002, for an additional estimated 17.08 acres
- **★Projects located in:**
 - 22 of 67 Counties
 - 14 of 20 Subbasins



PWRP Quick Facts 2002

- **★5**th monitoring year
- *3rd published monitoring report
- **★Field surveys conducted in July &**August
- ★Pennsylvania's drought emergency is reflected in several sites



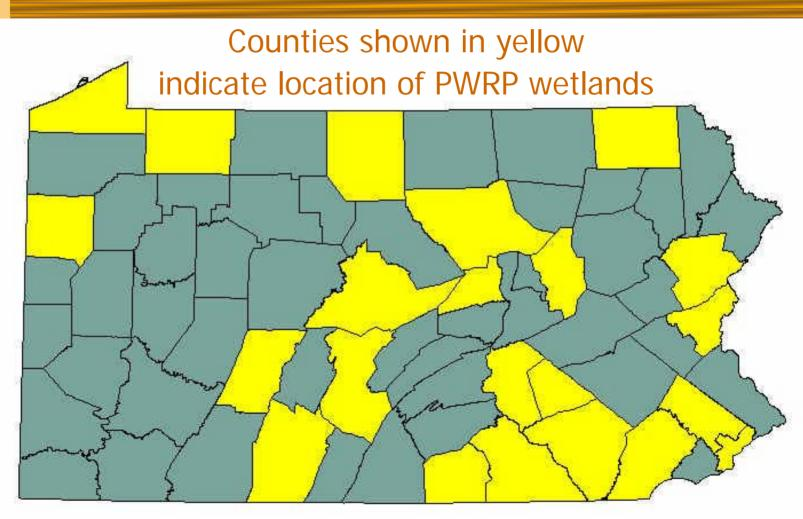
Project		Date	Monitoring	Current
Number	County	Constructed	Year	Size
D01F48-001	Northampton	September-02	0	4
D01145-001	Monroe	October-96	4	3.18
D02A45-002	Monroe	October-97	4	0.24
D02A45-002	Chester	December-01	0	11.18
D03F46-001	Montgomery	September-00	2	0.75
D03F51-001	Philadelphia	November-01	1	1.7
D03H15-002	Chester	July-99	3	1.5
O16A25-001	Erie	August-98	4	4
O16B62-001	Warren	November-98	4	4.2
O16C53-001	Potter	September-00	2	1
O18D11-001	Cambria	July-97	4	1.08
O20A43-001	Mercer	September-97	4	11.74
O20A43-002	Mercer	September-02	0	1.5
P13A05-001	Bedford	September-00	2	9
P13A05-002	Bedford	September-01	1	1
P13D01-001	Adams	July-97	4	0.92
P13D01-002	Adams	October-98	4	5.82
S04D58-001	Susquehanna	September-00	2	2.24
S05C19-001	Columbia	June-97	4	0.91
S05E19-002	Cambria	July-98	4	1.73
S06A14-001	Centre	August-99	3	3
S06C22-001	Dauphin	September-99	3	0.29
S07D38-001	Lebanon	April-02	1	2
S07H67-001	York	August-01	1	0.5
S07J36-001	Lancaster	October-98	4	2.15
S07J36-002	Lancaster	November-99	3	1.75
S07J36-004	Lancaster	August-99	3	0.26
S07K36-001	Lancaster	September-00	2	2.25
S07K36-002	Lancaster	August-01	1	11
S09C14-001	Centre	May-01	1	0.5
S10A41-001	Lycoming	September-00	2	3.89
S10B41-001	Lycoming	June-99	3	0.65
S10C60-001	Union	October-97	4	0.34
S11B31-002	Huntingdon	September-98	4	0.67
S11B31-003	Huntingdon	November-99	3	0.77
S11B31-004	Huntingdon	September-00	2	0.5
S11C05-001	Bedford	September-00	2	1
S11C05-002	Bedford	September-01	1	0.7
S11D05-001	Bedford	September-01	1	2
S11D31-001	Huntingdon	July-97	4	0.74
S11D31-002	Huntingdon	September-00	2	0.6
S11D31-003	Huntingdon	June-02	0	0.4
42 projects	22 counties	Total		103.65

PWRP Sites

* Table shows all PWRP wetland replacement sites that are either constructed or are currently being constructed and due to be finished by the end of 2002



Counties





D02A45-001



- * Monroe County
- **★ Constructed 10/96**
- ★ 3.5 acres PEM/PFO/POW
- Vegetation continues to fill in
- * 2001 (top photo) & 2002 (bottom photo)
- Well established wetland community



D02A45-002

- **★** Monroe County
- * Constructed 10/97
- * 0.4 acres PEM/POW
- * Although viewed from different angles, little has changed from 2001 (top photo) to 2002 (bottom)
- Well established wetland community





D03F46-001

★ Montgomery County

★ Constructed 09/00


★ 3 acres PEM/POW

★ Photos from 2001

(top) and 2002

(bottom)

★ Scheduled for vegetative enhancement





D03F51-001



- * Philadelphia County
- * Construction completed 11/01
- **★** 2 acres PEM/PFO
- * Recently completed, this wetland is thriving
- * Photos show two varied areas within the wetland in 07/02



D03H15-002

* Chester County

★ Constructed 07/99

* 1.5 acres PEM

* Photos from 2001 (top) and 2002 (bottom)

* Well established, seasonally saturated wetland





O16A25-001



- * Erie County
- * Constructed 08/98
- * 4 acres PEM
- Photos from 2001 (top photo) and 2002 (bottom)
- Well established, restored, seasonally saturated wetland community



016B62-001



★Constructed 11/98

★4.2 acres PEM

*Photos from 2001 (top) and 2002 (bottom)

★Well established wetland community



016C53-001

- * Potter County
- **★** Constructed 09/00
- * 2 acres PEM
- ★ Spikerush (Eleocharis sp.) continue to fill in from 2001 (top) to 2002 (bottom) despite drought conditions







018D11-001

- * Cambria County
- * Constructed 07/97
- ★ 1.3 acres PEM/POW
- Photo shows wetland area07/01
- Establishment of wetland community is progressing
- * Vegetative enhancements, for educational purposes, are being coordinated with landowner at his request.





O20A43-001

- * Mercer County
- * Constructed 09/97
- * 12.5 acres
- * Same wetland area, although from a different angle, in 2001 (top) and 2002 (bottom)
- Well established mixed of PEM, PSS, PFO, & POW created & restored wetlands







P13A05-001





- **★** Constructed 09/00
- **★** 6 acres PEM/POW

★ Increase in vegetation of approximately 5% from 2001 (left photo) to 2002 (right)



P13A05-002




- **★** Construction finished 09/01
- **★** 1 acre PEM/POW
- ★ Photos show vegetation growth in two areas of the wetland in 2002



P13D01-001

- * Adams County
- * Constructed 07/97
- * 2 acres PEM/POW
- Photos of same area, just different angle, show little change from 2001 (top photo) to 2002 (bottom)
- Well established wetland community





P13D01-002

- * Adams County
- * Constructed 10/98
- * 4.7 acres PEM
- ★ Pictures from a varied angle show little change in this seasonally saturated area from 2001 (top) to 2002 (bottom)
- * This site struggles under the drought conditions of the past few years







S04D58-001

- * Susquehanna County
- * Constructed 09/00
- * 2.25 acres PEM/POW
- Progress is slow but constant from 2001 (top photo) to 2002 (bottom)
- ★ Landowner reports use by numerous amphibians, green & great blue herons, flickers & mourning doves, as well as occasional visits from mallard & wood ducks.



S05C19-001

- **★Columbia** county
- **★Constructed 06/97**
- **★1.7 acres** PEM/POW
- *Photos from 2001 (top) to 2002 (bottom)
- *A well established wetland community







S05E19-002



- ★ Cambria County
- **★ Constructed 07/98**
- **★ 1.8 acres PEM/POW**
- Photos of same wetland area, viewed from different angels, in 2001 (top) & 2002 (bottom)
- ★ Wetland community is well established



S06A14-001



- **★ Centre County**
- * Constructed 08/99
- **★** 3 acres PEM/POW
- * Photos from 2001 (top photo) & 2002 (bottom)
- *An established wetland community



S06C22-001

- *Dauphin
 County
- *Constructed 10/99
- **★**0.3 acres PEM/POW



- **★Photo of site in 07/02**
- *Wetland community is well established



S07D38-001



- * Lebanon County
- **★ Construction**concluded 05/02
- * 2.5 acres PEM
- Photos show two adjacent areas of wetland site in 07/02
- Vegetative community is beginning to establish



S07H67-001



- **★** Constructed 08/01
- **★** 0.5 acres PEM/POW
- ★ Photos show almost adjacent areas in 07/02, the first monitoring year



S07J36-001



- * Lancaster County
- * Constructed 10/98
- * 2.6 acres PEM/POW
- ★ Progress is slow but constant as can be seen in these comparison photos from 2001 (left) to 2002 (right)



S07J36-002

- * Lancaster County
- * Constructed 11/99
- * 1.75 acres PEM
- * Same area of seasonally saturated wetland shown from different angles in 2001 (top photo) & 2002 (bottom)
- Wetland has been struggling under drought conditions





S07J36-004

- * Lancaster County
- * Constructed 08/99
- * 0.3 acres PEM
- Wetland area photos shows little
 change from 2001 (top photo) to 2002 (bottom)
- ★ Seasonally saturated wetland community is well established







S07K36-001

- * Lancaster County
- * Constructed 09/00
- * 2.3 acres PEM

★ Wetland vegetation is

filling in this area

of the wetland and maturing

nicely from

2001 (top

photo) to 2002

(bottom)






S07K36-002



- * Lancaster County
- **★ Constructed** 08/01
- **★** 5 acres PEM
- *A 2002 photo shows vegetation beginning to emerge on this site



S09C14-001





- * Centre County
- **★** Construction finished 08/01
- **★** 0.25 acres PEM/POW
- ★ Vegetation is filling in
- * 2 photos from 2002 show adjacent wetland areas



S10A41-001

- * Lycoming County
- * Constructed 09/01
- * 1.6 acres PEM
- * Photo shows area of seasonally saturated







S10B41-001



- **★ Lycoming County**
- **★ Constructed** 06/99
- **★1** acre PEM/POW
- Expansion of vegetation by approximately 10% into open water areas from 2001 (top photo) to 2002 (bottom)



S10C60-001



★ Union County

★ Constructed 10/97

★ 0.6 acres PEM/POW

★ Comparison photos from 2001 (left) and 2002 (right)



S11B31-002



★ Huntingdon County

★ Constructed 09/98

* 1 acre PEM/POW

* Photos from 2001 (left) and 2002 (right)



S11B31-003

- * Huntingdon County
- * Constructed 11/99
- **★** 1 acre PEM/POW
- ★ Comparison photos from 2002 (bottom) & 2001 (top)
- ★ Established wetland community





S11B31-004



* Huntingdon County

(bottom)

★ Constructed 09/00

* 0.5 acres PEM

*Photos of approximately the same area of the seasonally saturated wetland from 2001 (top photo) to 2002



S11C05-001



- **★** Bedford County
- * Constructed 09/00
- **★** 1 acre PEM/POW
- ★ Photos show two adjacent areas of the wetland site in 2002
- * Vegetation is developing nicely



S11C05-002

- **★** Bedford County
- Constructioncompleted 09/01
- * 1 acre
- Photos show wetland areas in 07/02, the first monitoring year
- * Allowing vegetation to fill in naturally, if unable, vegetative remediation will be performed





S11D05-001



- **★** Bedford County
- * Construction completed 09/01
- ★ 1 acre PEM/POW
- ★ Photos show wetland areas in 07/02, the first monitoring year



S11D31-001



- * Huntingdon County
- **★ Constructed 07/97**
- * 2 acres PEM/POW
- Photos of a seasonally saturated portion of the wetland from 2001 (top) to 2002 (bottom)
- Well established wetland community



S11D31-002

* Huntingdon County

* Constructed 09/00

★ 0.6 acres PEM

* Comparison photos

show how

vegetation is successfully filling in (2002, bottom photo) previously open areas (2001, top)

